(May 20-25 2012 at Makuhari, Chiba, Japan)

©2012. Japan Geoscience Union. All Rights Reserved.

AGE04-01

会場:101A



時間:5月20日09:00-09:15

Development of a tensiometer-TDR coil probe for the measurement of soil-water retention curves on water-repellent soils Development of a tensiometer-TDR coil probe for the measurement of soil-water retention curves on water-repellent soils

Shaphal Subedi<sup>1\*</sup>, Ken Kawamoto<sup>1</sup>, Per Moldrup<sup>2</sup>, Lis Wollesen de Jonge<sup>3</sup>, Toshiko Komatsu<sup>1</sup> SUBEDI, Shaphal<sup>1\*</sup>, Ken Kawamoto<sup>1</sup>, Per Moldrup<sup>2</sup>, Lis Wollesen de Jonge<sup>3</sup>, Toshiko Komatsu<sup>1</sup>

<sup>1</sup>Saitama University, <sup>2</sup>Aalborg University, <sup>3</sup>Aarhus University <sup>1</sup>Saitama University, <sup>2</sup>Aalborg University, <sup>3</sup>Aarhus University

Soil- water repellency accounts for influencing many of the key soil hydrological processes such as reduced infiltration, preferential flow and surface water flow. Water repellency- induced fingered flow can lead to considerable variations in water content in an initially water repellent soil. The precise and continuous measurement of hydraulic properties of water repellent soils is important for understanding soil-water interaction. Moreover, there is a need for small-scale, non destructive measurement techniques to obtain direct, high resolution measurement of soil-water content and water potential. To study the soil-water retention properties for hydrophobized sands and natural volcanic ash soil during repeated wetting and drying processes, a mini tensiometertime domain reflectometry (T-TDR) coil probe was developed with dimensions of 6-mm diameter and 30-mm length. Seven mini T-TDR coil probes were developed and the performances were tested against Toyoura sand, hydrophobized sands and volcanic ash soil. Due to the poor performance of dielectric mixing models, a simple two-point calibration equation was proposed. The new mini T-TDR coil probe also provided reliable, simultaneous measurements of volumetric water content and soil-water potential (h) measurements when investigating the soil-water retention characteristics of hydrophobized sands and natural volcanic ash soils under repeated wetting and drying cycles.

 $\neq - \nabla - F$ : Mini T-TDR coil probe, soil-water retension, water repellency Keywords: Mini T-TDR coil probe, soil-water retension, water repellency

(May 20-25 2012 at Makuhari, Chiba, Japan)

©2012. Japan Geoscience Union. All Rights Reserved.

AGE04-02

会場:101A

時間:5月20日09:15-09:30

# マルチステップ吸水・排水実験による黒ボク土のヒステリシスを含む水分移動関数 の推定 Parameter Estimation of Hysteretic Soil Hydraulic Functions of an Andisol using the Multistep Outflow-inflow Experiments

Rudiyanto Rudiyanto<sup>1\*</sup>, 取出 伸夫<sup>1</sup> RUDIYANTO, Rudiyanto<sup>1\*</sup>, TORIDE, Nobuo<sup>1</sup>

<sup>1</sup> 三重大学大学院生物資源学研究科

<sup>1</sup>Graduate school of Bioresources, Mie University

Japanese volcanic ash soils, Andisols, have unique physical properties. For example, the water retention curve of an Andisol generally has a dual-porosity shape resulting from separate macropore (inter-aggregate) and micropore (intra-aggregate) contributions, and a very high saturated water content (often as high as  $0.85 \text{ cm}^3/\text{cm}^3$ ) because of the inherent nature of soil aggregation in these soils. Since capillary retention is dominant in inter-aggregate pores, hysteresis in water retention curves may occur between drying and wetting processes. This study presents inverse estimation of hysteretic soil hydraulic functions of Andisol using the multistep outflow-inflow experiments.

An Andisol from an upland field at the National Institute of Vegetable and Tea Science in Mie, Japan was passed through 2 mm sieve. The soil was packed with a bulk density of 0.75 g/cm3 in .a 5-cm-long, 5-cm-diameter acrylic column having a porous plate at the bottom. The bottom boundary pressure ranging from 0 to -85 cm was controlled for drainage and wetting from the bottom. A tensiometer was installed horizontally at 2.5 cm depth. Cumulative water outflow-inflow was monitored based on the weight of the soil column.

Soil hydraulic functions described with a bimodal van Genuchten (VG) introduced by Durner (1994) were separately estimated for drainage and wetting. We assumed hysteresis only appears in the first part of the VG function. When ?1 values for the first VG are different between drying ( $alpha_1^d$ ) and wetting ( $alpha_1^w$ ), however, hysteretic unsaturated hydraulic conductivity in terms of water contents appears in lower water contents. Hence we defined an independent  $alpha_1^k$  for the unified unsaturated conductivity in terms of water contents. Initial values for the bimodal VG were determined based on the observed water retention curve. Parameters alpha1, n1, w2, Ks and I were optimized for the objective functions of pressure readings, cumulative water flux at the bottom, and the average water contents of the soil column using HYDRUS1D. The modified hydraulic conductivity in term of bimodal VG was found to successfully describe hysteretic soil water retention and unsaturated hydraulic conductivity in term of pressure head, whereas the estimated unsaturated hydraulic conductivity is non-hysteric in terms of water content.

#### キーワード:黒ボク土,ヒステリシス,水分保持曲線,不飽和透水係数,逆解析

Keywords: Andisol, Hysterisis, Water retention curve, Unsaturated hydraulic conductivity, Inverse analysis

(May 20-25 2012 at Makuhari, Chiba, Japan)

©2012. Japan Geoscience Union. All Rights Reserved.

AGE04-03

会場:101A



時間:5月20日09:30-09:45

# Occurrence of soil water repellency and implications for the filtering function of soils Occurrence of soil water repellency and implications for the filtering function of soils

Karin Mueller<sup>1\*</sup>, Markus Deurer<sup>1</sup>, Carlo van den Dijssel<sup>1</sup>, Karen Mason<sup>1</sup>, Paramsothy Jeyakumar<sup>1</sup>, John Carter<sup>1</sup>, Brent Clothier<sup>1</sup> MUELLER, Karin<sup>1\*</sup>, Markus Deurer<sup>1</sup>, Carlo van den Dijssel<sup>1</sup>, Karen Mason<sup>1</sup>, Paramsothy Jeyakumar<sup>1</sup>, John Carter<sup>1</sup>, CLOTH-IER, Brent<sup>1</sup>

<sup>1</sup>Plant & Food Research

<sup>1</sup>Plant & Food Research

There is increasing global concern about soil water repellency (SWR) as a soil degradation process. SWR is a transient property expressed in patchy wetting-up behaviour of soils once they dry out below a soil-specific critical water content. It might pose a threat to the delivery of soil ecosystem services in particular to the regulating services in relation to water and carbon, and food provisioning. The understanding of the economic, ecological and environmental consequences of SWR is still limited. Moreover, we are unable to predict when and where SWR will occur, or when it might disappear.

To improve our knowledge on the extent of SWR in the North Island of New Zealand, we conducted a survey on the occurrence of SWR under pastoral land use. We sampled the top 4 cm of soils across 50 sites from ten soil orders and five drought-proneness classes in the summer 2009/10. We found that 98% of the sites will become hydrophobic when they dry out, and that 70% of the sites were hydrophobic at the time of sampling. The survey revealed that the phenomenon of SWR is prevalent throughout all regions and it is independent of climate but it is influenced by soil order. The degree of SWR and its persistence for air-dried samples were positively correlated with the soils carbon and nitrogen contents, and negatively with bulk density. The persistence of SWR for field-fresh samples was additionally negatively correlated with the soil water content.

To improve our understanding of the environmental consequences of SWR, we conducted field and laboratory experiments with water-repellent soils from New Zealand. We focused on the local scale runoff, infiltration and leaching processes. Theoretically, in a hydrophilic dry soil, water infiltrates across the entire cross section of the soil surface. While in soils suffering from SWR, water infiltrates only across a fraction of the soil surface in the form of fingers, or it runs off. Measuring water and ethanol infiltration with tension disc-infiltrometers in the field, we found that SWR indeed reduced water infiltration by up to a factor of 20. Solute transport experiments through intact soil columns in the laboratory revealed that the soils buffering and filtering services were compromised by soil-water repellency. Enhanced preferential flow was found in the hydrophobic soils with elevated levels of soil organic matter. To quantify directly the impact of SWR on runoff, we developed a laboratory-scale runoff measurement apparatus. We compared the runoff resulting from the run-on of water with that resulting from an ethanol solution. The experiments with the ethanol solution can be taken as a proxy measure of the wetting-up behaviour of hydrophilic soils. No runoff occurred in the experiments with ethanol from any of the soils. We observed that runoff of water did not occur evenly across the entire soil slab, but was concentrated in channels, and covered only a fraction of the soil surface. Consequently, even a soil with an extremely high persistence of SWR resulting in almost the entire run-on water running off the soil slab, lost only a relatively small fraction of the soil slab, lost only a relatively small fraction of the soil slab, and that the potential for nutrient loss in runoff from hydrophobic soils is limited.

Our research demonstrated that the filtering and buffering functions of water-repellent soils were compromised at the local scale. Integrating these local phenomena up to a larger scale of a catchment is not straightforward. We are unable to predict the larger-scale impact of water-repellent soils on catchment hydrology, and nor could we predict the impact on the regulating and provisioning ecosystem services that soils provide. More research is needed to understand better the causes and occurrence of SWR, and the larger-scale environmental, ecological and economic impacts of SWR.

 $\neq - \nabla - k$ : soil water repellency, infiltration, preferential flow, runoff, pesticide transport, soil organic carbon Keywords: soil water repellency, infiltration, preferential flow, runoff, pesticide transport, soil organic carbon

(May 20-25 2012 at Makuhari, Chiba, Japan)

©2012. Japan Geoscience Union. All Rights Reserved.

AGE04-04



時間:5月20日09:45-10:00

### Mass and Heat Transport Characteristics in Differently-Decomposed Peaty Soils at Variably-Saturated Conditions Mass and Heat Transport Characteristics in Differently-Decomposed Peaty Soils at Variably-Saturated Conditions

Shiromi Himalika Dissanayaka<sup>1\*</sup>, Shoichiro Hamamoto<sup>1</sup>, Ken Kawamoto<sup>2</sup>, Toshiko Komatsu<sup>1</sup> Shiromi Himalika Dissanayaka<sup>1\*</sup>, Shoichiro Hamamoto<sup>1</sup>, Ken Kawamoto<sup>2</sup>, Toshiko Komatsu<sup>1</sup>

<sup>1</sup>Department of Civil and Environmental Engineering, Saitama University, Japan, <sup>2</sup>Institute for Environmental Science and Technology, Saitama University, Japan

<sup>1</sup>Department of Civil and Environmental Engineering, Saitama University, Japan, <sup>2</sup>Institute for Environmental Science and Technology, Saitama University, Japan

Peaty soils in wetlands are known as one of the major sources and sinks of global C and it is escaped as greenhouse gases to the atmosphere (e.g., Alm et al., 1999; Pilegaard et al., 2003). Knowledge of mass and heat transport characteristics in differently-decomposed and variably textured peaty soils at different moisture contents is important for simulating the emissions of the greenhouse gases, especially methane, from the wetlands (e.g., Alm et al., 1999; Pilegaard et al., 2003). Unique physical Characteristics of peaty soils such as high organic matter content, high total porosity and volume shrinkage may influence various transport properties of peaty soils. In this study, the analogies and differences between the soil transport parameters were investigated for differently-textured and variably-saturated soils and unified models were developed based on modified Archie s laws.

The study site was Bibai marsh, Hokkaido in Japan. Undisturbed peat samples were taken from three different sites in Bibai marsh at different depths using 100cm3 cylindrical cores. Peat 1 samples were sampled inside the marsh area, while Peat 2 samples were sampled from the area nearby a drainage ditch surrounding the marsh. Peat 3 samples were obtained from forested area located outside the wetland. Fiber contents showed that Peat 3 samples were the most decomposed followed by Peat 2 and Peat 1 samples. The peat samples were initially saturated and subsequently drained using two different methods corresponding to the matric suction ranges. The thermal conductivity (TC), gas diffusivity (Dp), air permeability (Ka) and unsaturated hydraulic conductivity (Kunsat) were measured at different soil moisture suction levels.

A percolation threshold was introduced for each heat and mass transport parameter and the normalized TC, Dp, Ka and Kunsat as a function of normalized fluid content suggested a strong analogy between these parameters. This analogy was well represented by an excluded volume expansion of Archie s second law. It showed a clear two-region behavior suggesting the applicability of the new two-region model concept for bimodal porous materials. However, each parameter showed its own characteristic behavior with different fluid contents. Model curves for the each transport parameter by using Archie s law with reference point (EXAR) were fitted well to the measured data for all transport parameters for both pore regions. And the consistent parameter values of the Archie saturation exponents (n) in two regions were obtained for three peaty soils. Thus, the EXAR models seem useful for describing the two-region behaviors of heat and mass transport parameters for peaty soils. In perspective further studies will be conducted to obtain all four parameters across same soil moisture conditions.

 $\neq - \nabla - F$ : Mass and heat transport, Peaty soil, Differently decomposed, Differently saturated Keywords: Mass and heat transport, Peaty soil, Differently decomposed, Differently saturated

(May 20-25 2012 at Makuhari, Chiba, Japan)

©2012. Japan Geoscience Union. All Rights Reserved.

AGE04-05

会場:101A

時間:5月20日10:00-10:15

## 河川流域における水田農薬動態のモデル化-筑後川支流域を事例として-Modeling of fate and transport of rice pesticide in river basin a case study for the Chikugo River basin

近藤 圭<sup>1\*</sup>, 渡邊裕純<sup>1</sup>, Thai Khanh PHONG<sup>2</sup>, 吉野克則<sup>3</sup>, 平松和昭<sup>4</sup>, 井上剛<sup>5</sup> KONDO, Kei<sup>1\*</sup>, WATANABE Hirozumi<sup>1</sup>, PHONG, THAI K.<sup>2</sup>, YOSHINO Katsunori<sup>3</sup>, HIRAMATSU Kazuaki<sup>4</sup>, INOUE Tsuyoshi<sup>5</sup>

<sup>1</sup> 東京農工大学, <sup>2</sup> クイーンズランド大学, <sup>3</sup> 積水化学工業株式会社, <sup>4</sup> 九州大学, <sup>5</sup> 福岡県南広域水道企業団 <sup>1</sup>Tokyo University of Agriculture and Technology, <sup>2</sup>University of Queensland, <sup>3</sup>Sekisui Chemical CO., LTD, <sup>4</sup>Kyusyu University, <sup>5</sup>Water Supply Authority of Southern Fukuoka Prefecture

Pesticide runoff from paddy field is one of the major causes on non-point source pollution in aquatic environment. It may induce the adverse effects on the aquatic life via pesticide exposure. Various monitoring studies have reported that rice pesticides were detected at public water area during rice cultivation season so far. Meanwhile, verification of monitoring results using a mathematical model based on the field data have hardly conducted. Therefore, this study aims to develop a mathematical model to assess the pesticide exposure in paddy watershed.

An integrated model, named the PCPW model, was developed in this study. The model consists of three sections; river section, paddy block section, and non-paddy section. In the river section, while solving Saint-Venant equations were solved numerically with the Preissmann implicit scheme for unsteady flow simulation, one-dimensional advection dispersion equation was solved with the modified finite element method to predict pesticide concentrations. In the paddy block section, a compartment model, named PCPF-B model, was used to simulate water balance and pesticide fate and transport in multiple paddy plots simultaneously. As for the non-paddy section, rainfall-runoff processes for city, upland and forest were estimated using a modified tank model. Numerical solutions of the PCPW model were coded with Visual Basic for Applications in Microsoft ExcelR.

The PCPW model was verified by comparing simulated results with rice herbicides concentrations collected in Kose river basin located Fukuoka Prefecture, Japan. Hydrologic and soil data in Kose River basin were imported from Geographical Information System (GIS). The target basin was divided into sub-basin. The extracted numerical data such as elevation, area of individual land uses and physicochemical properties of paddy soil were assigned as the input parameters of each sub-basin. The observed data of discharge at reservoir and estimated values from the tank model for forest were imposed as the upstream boundary condition for unsteady flow simulation. Information regarding applied herbicide, such as application date and usage ratio, physicochemical properties, and recommended water management were prepared from literatures. The two rice herbicides, pretalachlor and mefenacet were selected as the target compounds. Simulation was conducted from June to July in 2009. Simulated herbicide concentrations at up-, mid- and downstream of Kose River were evaluated with observed concentrations.

Results showed that river flow rates were predicted satisfactory. The simulated herbicide breakthrough curves show two distinct shapes; broad and sharp ones. Judging from rainfall data and applied water management scenario, it was considered that the former was due to water management and the latter was due to intensive rainfall events. Aforementioned results indicated that the PCPW model was potentially applicable for advanced assessment tool of pesticide exposure in river basin.

Keywords: rice herbicide, simulation model, river basin, GIS

(May 20-25 2012 at Makuhari, Chiba, Japan)

©2012. Japan Geoscience Union. All Rights Reserved.



AGE04-06

会場:101A

# 耕起方法が土壌中の二酸化炭素の挙動に及ぼす影響に関する研究 Behaviors of carbon dioxide in soils as affected by tillage systems

郭 琳琳<sup>1</sup>\*, 宮崎 毅<sup>1</sup>, 西村 拓<sup>1</sup>, 井本 博美<sup>1</sup>

GUO, Linlin<sup>1\*</sup>, MIYAZAKI, Tsuyoshi<sup>1</sup>, NISHIMURA, Taku<sup>1</sup>, IMOTO, Hiromi<sup>1</sup>

1 東京大学

<sup>1</sup>University of Tokyo

Agricultural practices have the potential to store or emit greenhouse gas which is a crucial part of sustainable development. Therefore the study of carbon sequestration especially the behaviors of carbon dioxide in soils under different agricultural practices are so significant. Considered about tillage is one of the most important agricultural managements and some contradictions also existed in recent literatures, this research aimed at the effects of tillage management on carbon dioxide behaviors (CO<sub>2</sub> flux, concentration) and carbon store in soil. We sampled the undisturbed soil columns from the field and incubated in greenhouse that the temperature and water content were controlled. The results indicated that: The cumulated CO<sub>2</sub> flux of tillage soil was  $377.8g m^{-2}$  that was greater than no tillage soil ( $332.3 g m^{-2}$ ) during the whole incubation period. But the significant higher CO<sub>2</sub> concentrations in no tillage soil profile were measured compared with the tillage soil especially in the 7.5cm, 12.5cm, 20cm and 30cm depth. The result did not coincide with the general situation that high concentration may reflect the high production of CO<sub>2</sub> behaviors and carbon cycling in soil were affected by tillage systems and the mechanism of the impacts on CO<sub>2</sub> production and transfer will be detailed analyzed in the presentation.

Keywords: Tillage systems, CO2 flux, CO2 concentrations, Soil carbon, Incubation experiment

(May 20-25 2012 at Makuhari, Chiba, Japan)

©2012. Japan Geoscience Union. All Rights Reserved.

AGE04-07



時間:5月20日11:00-11:15

# Characterization of Solid waste material from industrial landfill in Japan Characterization of Solid waste material from industrial landfill in Japan

Damith Nandika Hiniduma Liyanage<sup>1\*</sup> Damith Nandika Hiniduma Liyanage<sup>1\*</sup>

<sup>1</sup>1Graduate School of Science and Engineering, Saitama University, Japan <sup>1</sup>1Graduate School of Science and Engineering, Saitama University, Japan

T. Koide2, K. Kawamoto1, 2, S. Hamamoto1, 2, T. Komatsu1, 2, and K. Endo3

1Graduate School of Science and Engineering, Saitama University, Japan

2Institute for Environmental Science and Technology, Saitama University, Japan

3Center for Material Cycles and Waste Management Research, National Institute for Environmental Studies, Japan Abstract

Knowledge of geotechnical properties of solid waste properties and their dependencies on the age (i.e., degradation of organic matter) and composition of solid waste material is important for optimizing design of engineering landfill and assessing its long-term performance. In this study, geotechnical properties of solid material with different size fractions taken from an industrial waste landfill in Japan were measured. Laboratory tests were performed to determine the index properties of water content, grain size distribution and composition, total organic content, C/N ratio, specific gravity, Atterberg limits, pH and EC values, and geotechnical properties of compaction, compressibility and shear strength parameters. Field moisture content of solid waste was around 48% and liquid limit and plastic limits were 65% and 42%, respectively. The specific gravities of solid waste material were 2.72 and 2.62 for the finer fraction (grain size less than 2mm) and coarser fraction (grain size lesser than 10mm) respectively. The C/N ratio of waste was around 56 for finer fractions. In addition, ignition losses were about 18.2% and 17.2% for finer fraction and coarser fraction, respectively. Higher C/N ratio and ignition loss value might suggest that the solid waste at finer fraction contains higher amount of less-decomposable organic matters. The pH value of landfill material is about 8.8 and EC value is about 2.8mS/cm, then both values prove that waste material is alkaline. Based on the measurement of the geotechnical properties for solid waste material is alkaline. Based on the measurement of the geotechnical properties for solid waste material is alkaline.

KEYWORDS: solid waste, landfill, index properties, geotechnical properties, degradation

(May 20-25 2012 at Makuhari, Chiba, Japan)

©2012. Japan Geoscience Union. All Rights Reserved.

AGE04-08

会場:101A

時間:5月20日11:15-11:30

Kinetics of Biological Methane Oxidation for Some Selected Composts and Landfill Cover Soil Kinetics of Biological Methane Oxidation for Some Selected Composts and Landfill Cover Soil

Zafar Abbas<sup>1\*</sup>, Shoichiro Hamamoto<sup>2</sup>, Ken Kawamoto<sup>2</sup>, Toshiko Komatsu<sup>2</sup> ABBAS, Zafar<sup>1\*</sup>, Shoichiro Hamamoto<sup>2</sup>, Ken Kawamoto<sup>2</sup>, Toshiko Komatsu<sup>2</sup>

<sup>1</sup>Graduate School of Science and Engineering, Saitama University, 225 Shimo - Okubo, 338-8570 Japan, <sup>2</sup>Institute for Environmental Science and Technology, Saitama University, 225 Shimo-Okubo, Sakura-Ku,

<sup>1</sup>Graduate School of Science and Engineering, Saitama University, 225 Shimo - Okubo, 338-8570 Japan, <sup>2</sup>Institute for Environmental Science and Technology, Saitama University, 225 Shimo-Okubo, Sakura-Ku,

The microbial oxidation of methane in landfill cover soil highly contributes to reduced methane emissions from landfill sites. In previous studies, composts are used to promote methane oxidation since methane degradation rates in the landfill cover soils and composts can be expressed by biological kinetic parameters (Km: Vmax). In this study using two different compost materials and soil-compost mixtures at different moisture conditions, the biological kinetic parameters were measured. Compost samples with different water content were incubated under around 8% of CH4 as initial concentration at 30oC. The results from all incubation experiments showed that for every material there was an optimum moisture content at which microbial oxidation of methane is highest. Three kinetics parameters were calculated to fully describe methane oxidation kinetic and also assess the effect of oxygen concentration on methane oxidation rate.

 $\neq - \nabla - \beta$ : Composts, Landfill Cover Soil, Biological Kinetic Parameters Keywords: Composts, Landfill Cover Soil, Biological Kinetic Parameters

(May 20-25 2012 at Makuhari, Chiba, Japan)

©2012. Japan Geoscience Union. All Rights Reserved.





時間:5月20日11:30-11:45

# Composition change from fluvial to estuarine environment: Mahaweli River, Sri Lanka Composition change from fluvial to estuarine environment: Mahaweli River, Sri Lanka

Sansfica Young<sup>1\*</sup>, Hiroaki Ishiga<sup>1</sup>, Amarasooriya Pitawala<sup>2</sup> YOUNG, Sansfica<sup>1\*</sup>, Hiroaki Ishiga<sup>1</sup>, Amarasooriya Pitawala<sup>2</sup>

<sup>1</sup>Department of Geoscience, Shimane University, 690-8504, Matsue, Japan, <sup>2</sup>Department of Geology, University of Peradeniya, Peradeniya, Sri Lanka

<sup>1</sup>Department of Geoscience, Shimane University, 690-8504, Matsue, Japan, <sup>2</sup>Department of Geology, University of Peradeniya, Peradeniya, Sri Lanka

The sediments from the Mahaweli River is brought and deposited at the Trincomalee bay a natural deep submarine canyon. In the river most elemental concentrations increase with a decrease in particle size. Regional differences reflect the mass transfer process from terrestrial areas to coastal seas and the influence of the local marine geology. The mean chemical compositions of coastal sea sediments are not similar to those of stream sediments in adjacent terrestrial areas. This observation supports the fact that coastal sea sediments have certainly originated from a mixture of terrestrial and marine materials. The low concentrations of all elements except Sr and Ca in the bay area attribute to the dilution effect due to quartz. However, the spatial distributions of elemental concentrations are not always continuous between the land and coastal seas. The estuary circulation causes the heavy minerals to deposit in the west side of the Trincomalee bay and Th/Sc-Zr/Sc shows that the sediments are of andesite to rhyolite in composition.

 $\neq - \nabla - F$ : Mahaweli River, Trincomalee bay, heavy minerals, terrestrial, marine Keywords: Mahaweli River, Trincomalee bay, heavy minerals, terrestrial, marine

(May 20-25 2012 at Makuhari, Chiba, Japan)

©2012. Japan Geoscience Union. All Rights Reserved.

AGE04-10

会場:101A



時間:5月20日11:45-12:00

# Computational Physics of Flow Through Porous Media: Permeability Scaling Computational Physics of Flow Through Porous Media: Permeability Scaling

Winter Larry<sup>1\*</sup>, Hyman Jeffrey<sup>1</sup>, Smolarkiewicz Piotr<sup>2</sup> WINTER, Larry<sup>1\*</sup>, HYMAN, Jeffrey<sup>1</sup>, SMOLARKIEWICZ, Piotr<sup>2</sup>

<sup>1</sup>University of Arizona, <sup>2</sup>National Center for Atmospheric Research <sup>1</sup>University of Arizona, <sup>2</sup>National Center for Atmospheric Research

The advent of high-performance computers and advanced fluid dynamics simulation codes allows the Navier-Stokes equations to be solved in realistic three-dimensional pore spaces. As a result it is possible to perform computational experiments on virtual and real porous media that are equivalent in accuracy to physical experiments while yielding unprecedented levels of detail about the resulting flow fields. We will discuss a set of simulations that are aimed at understanding the dynamical basis behind empirical estimates of permeability like the Kozeny equation and related power law models. The Kozeny equation states that the permeability of a porous medium is proportional to the product of porosity with the square of mean hydraulic radius. A Kozenytype equation is a more general function of porosity and/or hydraulic radius that estimates permeability, in this case a power law. Since its introduction in 1927, the Kozeny equation has been widely applied, but with mixed results. We present computational evidence that the Kozeny equation is most accurate when applied to samples of porous media that fall in a range of porosities between 0.3 - 0.7. In general, the Kozeny equation does not apply to low or high porosity media, and it is less accurate than power law alternatives at all levels of porosity including 0.3 - 0.7. Specifically, we compare estimates of permeabilities based on the Kozeny equation to estimates obtained from three Kozeny-type power laws. Since we produce the entire velocity field within explicit an pore space, we also are able to observe individual streamlines and calculate their tortuosities. We compute statistics of streamline lengths and corresponding breakthrough curves. Based on these microscopic statistics we observe that streamlines fall into two classes: (1) normal streamlines of particles that remain near their neighbors throughout the flow field, i.e., streamlines with low Lyapunov exponents, and (2) streamlines with high Lyapunov exponents that exhibit chaotic behavior by swiftly moving away from their initial neighbors.

 $\neq - \nabla - F$ : Porous Media, Permeability Scaling, Kozeny equation, Streamlin Keywords: Porous Media, Permeability Scaling, Kozeny equation, Streamlin

(May 20-25 2012 at Makuhari, Chiba, Japan)

©2012. Japan Geoscience Union. All Rights Reserved.



AGE04-11

```
会場:101A
```

# Numerical analysis of fate and transport of leaked heat exchanger fluids in borehole Numerical analysis of fate and transport of leaked heat exchanger fluids in borehole

#### 森谷 慈宙 $^{1*}$ , 斎藤 広隆 $^1$ , 武藤 啓 $^1$ , 向後 雄二 $^1$

MORITANI, Shigeoki<sup>1\*</sup>, SAITO, Hirotaka<sup>1</sup>, MUTO, Hiromu<sup>1</sup>, Yuji Kohgo<sup>1</sup>

#### 1 東京農工大学, 2 東京農工大学, 3 東京農工大学, 4 東京農工大学

<sup>1</sup>Tokyo University of Agriculture and Technology, <sup>2</sup>Tokyo University of Agriculture and Technology, <sup>3</sup>Tokyo University of Agriculture and Technology

The ground source heat pump (GSHP) systems need to be evaluated in terms of potential risk on groundwater contamination due to the leakage of heat exchanger fluids. The antifreeze fluid is widely used as heat exchanger fluid for the closed GSHP system with ethylene glycol and propylene glycol. Although the toxicity of these fluids is low, the fluid leakage from the tube can deteriorate groundwater quality. As increasing in the installation of GSHP, the risk of ground and groundwater contamination becomes higher. The objective of this study was therefore to predict the fate and transport of leaked heat exchanger fluid around the borehole.

HYDRUS software was used in this study to simulate the fluids transport, which was based on the numerical solution of Richards equation for variably saturated water flow in porous media and advection-dispersion equations for solute transport in the liquid phase. The analysis domain was 10 m  $\times$  10 m  $\times$  50 m with 10 geological layers to mimic the GSHP system installed at the study site in Tokyo University of Agriculture and Technology. Hydrological and thermal properties obtained from borehole core samples were assigned to each layer. Several different leaking scenarios were simulated in this study. This study demonstrated that fate and transport of leaked heat exchanger fluids can be simulated by HYDRUS. This allows the users of GSHP to assess the potential risk of contaminating surrounding ground and groundwater.

 $\neq - \nabla - F$ : ground source heat pump, solute transport, potential risk of contaminating Keywords: ground source heat pump, solute transport, potential risk of contaminating

(May 20-25 2012 at Makuhari, Chiba, Japan)

©2012. Japan Geoscience Union. All Rights Reserved.

AGE04-12

荒川低地沖積堆積物における地下水質と間隙水組成 The groundwater quality and pore water composition of alluvial deposit in Arakawa Lowland, Japan

斎藤 健志<sup>1\*</sup>, Ei Ei Mon<sup>1</sup>, 濱本 昌一郎<sup>1</sup>, 竹村 貴人<sup>2</sup>, 斎藤 広隆<sup>3</sup>, 大西 純一<sup>1</sup>, 川本 健<sup>1</sup>, 小松 登志子<sup>1</sup> SAITO, Takeshi<sup>1\*</sup>, Ei Ei Mon<sup>1</sup>, Shoichiro Hamamoto<sup>1</sup>, Takato Takemura<sup>2</sup>, Hirotaka Saito<sup>3</sup>, Jun-ichi Ohnishi<sup>1</sup>, Ken Kawamoto<sup>1</sup>, Toshiko Komatsu<sup>1</sup>

<sup>1</sup> 埼玉大学 / 科学技術振興機構, <sup>2</sup> 日本大学 / 科学技術振興機構, <sup>3</sup> 東京農工大学 / 科学技術振興機構 <sup>1</sup>Saitama University / JST, <sup>2</sup>Nihon University / JST, <sup>3</sup>Tokyo University of Agriculture and Technology / JST

The ground source heat pump (GSHP) has been recognized as one of the most energy conserving systems. However, there is a possibility that the thermal disturbance by using the system might affect the subsurface environment including groundwater quality. In this study, the geochemical properties of the groundwater and pore water were discussed to assess the impact of GSHP on subsurface environments.

Three boreholes of 50 m depth were excavated in the campus of Saitama University and groundwater monitoring wells were installed with two strainers for the upper (GL-16.25 m to 17.80 m) and the lower (GL-38.70 m to 40.15 m) aquifers for each well. The groundwater was sampled from both aquifers for several times from October to November, 2011. Also the pore water was extracted by dilution method (dry sample: water = 1: 10) from twenty-one core samples obtained from one of three boreholes. The water quality such as pH, EC, DO, ORP, inorganic dissolved ions, heavy metals and dissolved gases were measured for the groundwater. Only inorganic dissolved ions and heavy metals were measured for the pore water.

In the lower aquifer, the groundwater showed Ca-HCO3 type, while in the upper aquifer, it was Na, Mg-HCO3 type and also contained higher concentrations of the dissolved components (EC), Li, B and Sr as compared to the lower aquifer. This might be because the upper aquifer consists of marine sediment. For both aquifers, DO and ORP showed low values and only NH4+ was detected as inorganic nitrogen. The dissolved gases such as H2S and CH4 were detected but almost no SO42- in the groundwater. These facts suggested that the groundwater in both aquifers is under the methanogenesis environment.

High concentrations of heavy metals such as As, Cr, Al and Fe were detected in the pore water of the layer below GL-40 m compared to upper layers. The pore water also contained higher concentrations of heavy metals with comparison to the ground-water. These results imply that heavy metals might dissolve to the groundwater with increase of the subsurface temperature.

キーワード:沖積堆積物,地下水,間隙水,重金属イオン

Keywords: alluvial deposit, groundwater, pore water, heavy metals



時間:5月20日14:00-14:15

(May 20-25 2012 at Makuhari, Chiba, Japan)

©2012. Japan Geoscience Union. All Rights Reserved.

AGE04-13



時間:5月20日14:15-14:30

# Temperature effects on hydro-mechanical characteristics of Kaolinite Temperature effects on hydro-mechanical characteristics of Kaolinite

Ei Ei Mon<sup>1\*</sup>, Shoichiro Hamamoto<sup>1</sup>, Takeshi Saito<sup>2</sup>, Ken Kawamoto<sup>1</sup>, Toshiko Komatsu<sup>1</sup> MON, Ei Ei<sup>1\*</sup>, HAMAMOTO, Shoichiro<sup>1</sup>, SAITO, Takeshi<sup>2</sup>, KAWAMOTO, Ken<sup>1</sup>, KOMATSU, Toshiko<sup>1</sup>

<sup>1</sup>Graduate School of Science and Engineering, Saitama University, <sup>2</sup>Institute for Environmental Science and Technology, Saitama University

<sup>1</sup>Graduate School of Science and Engineering, Saitama University, <sup>2</sup>Institute for Environmental Science and Technology, Saitama University

The concern of thermal effect on geo-mechanical behaviors of soils is growing especially due to the applications of ground source heat pumps (GSHP) as well as nuclear waste disposal facilities in geo-environment. The effects of temperature variation on hydro-mechanical characteristics of clay (Kaolinite) were investigated by using a modified oedometer test. The standard oedometer apparatus was modified by installing heat coils, bender elements, and water tanks, which enable the sequential measurements of consolidation characteristics, shear modulus, and hydraulic conductivity for the sample under different consolidation pressure and temperature conditions. In this study, pre-consolidated Kaolinite (ASP 100 clay) samples (6cm diameter with 10cm height) were used to perform consolidation tests at three temperatures (5°C, 15°C, 40°C). Under each consolidation pressure, the greater saturated hydraulic conductivity (K<sub>s</sub>) was observed at higher temperature whereas the void ratios were almost similar at the same consolidation pressure. Further measurements of shear modulus, pore size distribution, and surface areas analysis will be performed for the samples during consolidation tests at different temperature conditions. The hydro-mechanical characteristics of kaolinite induced by temperature such as volume change behaviors and hydraulic property will be discussed with information on the micro-scale pore structure of the samples.

 $\neq - \nabla - F$ : temperature, hydro-mechanical characteristics, Kaolinite, modified oedometer Keywords: temperature, hydro-mechanical characteristics, Kaolinite, modified oedometer

(May 20-25 2012 at Makuhari, Chiba, Japan)

©2012. Japan Geoscience Union. All Rights Reserved.

AGE04-14

会場:101A



時間:5月20日14:30-14:45

Fusion of Active and Passive Hydrologic and Geophysical Tomographic Surveys: The Future of Subsurface Characterization Fusion of Active and Passive Hydrologic and Geophysical Tomographic Surveys: The Future of Subsurface Characterization

Yeh Jim<sup>1\*</sup> YEH, Jim<sup>1\*</sup>

<sup>1</sup>University of Arizona <sup>1</sup>University of Arizona

This presentation explains the need for high-resolution imaging techniques to characterize the subsurface, and then discusses difficulties of traditional characterization approaches, followed by a presentation of recent advances in hydrologic/geophysical characterization of the subsurface: information fusion based on active tomographic survey concepts for field scale problems. It finally concludes with examples and propositions regarding how to collect and analyze data intelligently by exploiting natural recurrent events as energy sources for basin-scale passive tomographic surveys. The development of information fusion technologies that integrate traditional point measurements and active/passive hydrogeophysical tomographic surveys, as well as advances in sensor, computing, and information technologies may ultimately advance our capability of characterizing groundwater basins to achieve resolution far beyond the feat of current science and technology.

 $\neq - \nabla - F$ : tomographic survey, information fusion, hydrogeophysical, geophysical Keywords: tomographic survey, information fusion, hydrogeophysical, geophysical

(May 20-25 2012 at Makuhari, Chiba, Japan)

©2012. Japan Geoscience Union. All Rights Reserved.

AGE04-15

会場:101A



時間:5月20日14:45-15:00

#### SPATIO-TEMPORAL RELATIONSHIPS OF CATIONS-ANIONS, F, Fe, & Pb WITH As CONTAMINATED WATER OF KAUDIKASA, CHATTISGARH, INDIA SPATIO-TEMPORAL RELATIONSHIPS OF CATIONS-ANIONS, F, Fe, & Pb WITH As CONTAMINATED WATER OF KAUDIKASA, CHATTISGARH, INDIA

Dericks Shukla<sup>1\*</sup>, Chandra Shekhar Dubey<sup>1</sup>, Elvis Anup Shukla<sup>2</sup>, Naoto Matsue<sup>2</sup>, Bhupendra Kumar Mishra<sup>1</sup> SHUKLA, Dericks<sup>1\*</sup>, Chandra Shekhar Dubey<sup>1</sup>, Elvis Anup Shukla<sup>2</sup>, Naoto Matsue<sup>2</sup>, Bhupendra Kumar Mishra<sup>1</sup>

<sup>1</sup>Department of Geology, University of Delhi, Delhi., <sup>2</sup>Life Environmental Conservation Department, Ehime University, Matsuyama

<sup>1</sup>Department of Geology, University of Delhi, Delhi., <sup>2</sup>Life Environmental Conservation Department, Ehime University, Matsuyama

Water chemistry presents a widely research area where interactions at rock-water interfaces play a major role in governing the water quality. Elements that are not available in the rock minerals in contact with the water cannot be expected to be present in the final solution. All water contains inorganic contaminants but presence of arsenic has posed a great threat to human health. In recent years lots of work has been done on arsenic in groundwater of India, but its origin is not well established till now. The water sampling carried out in three consecutive years (2006, 2007, and 2008) from Kaudikasa area show high As contamination (max. 4.05 ppm or mg/L) along with high Fe (max. 22.23 mg/L), F (max. 1.85 mg/L) and Pb (max. 0.15 mg/L) well exceeding the WHO limit. Various plots (Piper, Durov, Schoeller) indicate that water belongs to fresh type of shallow zone which has not travelled a long distance according to Chebotarev sequence. There exists a good inverse relationship of cations-anions (except K) with As, Fe and Pb while a direct positive relationship occurs with F. The spatial variation plots show bimodal characteristics for nearly all elements, indicating the presence of a NW-SE boundary. Arsenic, having its source in felsic rocks, gets emplaced in N-S trending quartz reefs; it is leached out to groundwater at this NW-SE boundary. This arsenic is localized in this area, as shown by depth vs. distance and arsenic profile. Hence as one goes away from this hotspot, the arsenic concentration decreases. Thus the interactions of geochemical relationships play a major role in arsenic dispersion in this area.

 $\neq - \nabla - F$ : Arsenic, Lead, Spatio-Temporal Relationship, Groundwater Pollution, Kaudikasa, Chattisgarh Keywords: Arsenic, Lead, Spatio-Temporal Relationship, Groundwater Pollution, Kaudikasa, Chattisgarh

(May 20-25 2012 at Makuhari, Chiba, Japan)

©2012. Japan Geoscience Union. All Rights Reserved.

AGE04-16



時間:5月20日15:30-15:45

# Linking local soil transport processes to catchment hydrology and policy options Linking local soil transport processes to catchment hydrology and policy options

Brent Clothier<sup>1\*</sup>, Steve Green<sup>1</sup>, Markus Deurer<sup>1</sup>, Karin Mueller<sup>1</sup>, Alec Mackay<sup>2</sup>, Jon Roygard<sup>3</sup> CLOTHIER, Brent<sup>1\*</sup>, Steve Green<sup>1</sup>, Markus Deurer<sup>1</sup>, Karin Mueller<sup>1</sup>, Alec Mackay<sup>2</sup>, Jon Roygard<sup>3</sup>

<sup>1</sup>Plant and Food Research, <sup>2</sup>AgResearch, <sup>3</sup>Horizons Regional Council <sup>1</sup>Plant and Food Research, <sup>2</sup>AgResearch, <sup>3</sup>Horizons Regional Council

A dualism between measurement-modelling is needed to link knowledge of water and nutrient losses at the local scale in order to understand hydrology at the catchment scale. New measurement technologies and networks of remote devices, aided by a suite of rapidly improving modelling techniques, are leading to the development of knowledge to link land management of the catchments inventory of natural capital stocks to the diverse ecosystem services that flow from them (Clothier et al., 2011).

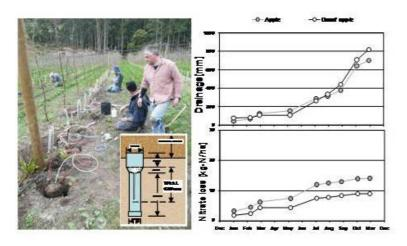
Tension fluxmeters, which mimic local hydraulic conditions in the field, are reasonably priced devices that can be installed in networks across catchments and connected wirelessly to record drainage in real-time. This enables timely manual sampling of their reservoirs to determine nutrient leaching. The results from our network of over 400 fluxmeters in New Zealand, Australia, Korea, and the Pacific Islands are providing detailed information to parameterise our mechanistic transport models. As we show, these biophysical models of transport in soil can then provide detailed understanding from which we can develop meta-models of leaching at the farm scale. From this meta-modelling, nutrient leaching from the patchwork of farm enterprises can linked to the measured quality of receiving water bodies. A challenge is to understand and model the attenuation of nutrients through the diverse transport-pathways to the receiving water bodies. Our initial attempts, just based on empirical inference, are described.

Policy to improve catchment-wide outcomes can take various forms: be it by direct regulation of nutrient inputs, or by grandparenting through benchmarking and then mandating for a reduction in nutrient losses. Alternatively, this can be done by assessing the value of the provisioning ecosystem services flowing from the landscapes natural capital stocks. We discuss the merits and disadvantages of the various approaches that have been used in different jurisdictions in New Zealand to address the critical issue of water quality in catchments.

Reference: Clothier, B.E., A.J. Hall, M. Deurer, S.R. Green and A.D. Mackay 2011. Soil Ecosystem Services: Sustaining Returns on Investment into Natural Capital. In: Sustaining Soil Productivity & Climate Change: Science, Policy and Ethics, Wiley-Blackwell, Chapter 9, pp 115-137.

Figure. Left: Installing tension fluxmeters in an apple orchard in Australia. Right: Measurements of cumulative drainage and cumulative leaching of nitrogen from two different New Zealand apple orchards.

 $\neq - \nabla - F$ : soil water transport, nutrient leaching, tension fluxmeters, modelling, water quality, policy Keywords: soil water transport, nutrient leaching, tension fluxmeters, modelling, water quality, policy



(May 20-25 2012 at Makuhari, Chiba, Japan)

©2012. Japan Geoscience Union. All Rights Reserved.

AGE04-17

会場:101A



時間:5月20日15:45-16:00

# マクロポアを使った土壌水浸透と保水性向上 Enhancing water infiltration and water-holding in soils by macropore system

森 也寸志<sup>1</sup>\*, 末継 淳<sup>1</sup>, 山本 哲也<sup>2</sup> MORI, Yasushi<sup>1</sup>\*, SUETSUGU, Atsushi<sup>1</sup>, YAMAMOTO, Tetsuya<sup>2</sup>

 $^{1}$  岡山大学,  $^{2}$  島根大学

<sup>1</sup>Okayama University, <sup>2</sup>Shimane University

Artificial macropore was introduced into degraded soil profile to enhance infiltration and water holding capacity. Degraded soils sometimes suffer from heavy rain and the impact of rain drops causes soil crust at the surface. This impermeable layer shows poor infiltration, resulting surface flow and erosion of fertile surface soils. Agriculture practice usually employs tillage, however, this traditional technique would break soil aggregates and cause another particle losses. Therefore, the key issue is enhancing infiltration without tillage. The objective of this research was that enhancing water infiltration into soils and control water distribution in soil profiles using artificial macropores.

Masa soils, one of the degraded soils in western Japan, were packed into columns (diameter:16cm, height:60cm) to 55cm with a bulk density of 1.45gcm-3. Rainfall was applied with a shower device once every three days to greenhouse experiment and continuously applied to growth chamber experiment. The amount of rainfall was maintained 400mm which is typical in semi-arid regions. The rainfall intensities were 2 and 20mmh-1, respectively. Water content was monitored at 10,30 and 50cm by soil water sensors. Moreover, overflow surface water was collected by plastic bottles.

As results at greenhouse experiments, columns with artificial macropores reduced surface water while control columns showed high surface water at 20mmh-1 rainfall. Artificial macropore columns induced rainfall water much deeper than control columns did. Rainfall intensity affected surface soil condition, making surface crust at 20mmh-1 intensity rainfall. At growth chamber experiments, temperature was controlled at 25 oC to observe water holding ability of artificial macropore columns. Because induced rainfall was kept in deeper profile in the columns, more water was held in artificial macropore columns than controlled columns. In all, artificial macropore systems enables control of infiltration water distribution and hold rainfall water much effectively than natural soil profile. It would make possible for degraded soil to keep water and nutrients in soil profiles.

キーワード: 土壌環境, マクロポア, 浸透, 炭素貯留

Keywords: soil environment, macropore, infiltration, carbon storage

(May 20-25 2012 at Makuhari, Chiba, Japan)

©2012. Japan Geoscience Union. All Rights Reserved.

AGE04-18

会場:101A



時間:5月20日16:00-16:15

# HP1 プログラムを用いた pH 条件の異なる変異荷電を持つ土中の汚染物質の移動モデル Contaminant Transport Modeling in a Soil with Variable Charge Properties under Different pH Conditions using HP1

陳 代文<sup>1</sup>\*, 取出 伸夫<sup>1</sup> CHEN, Daiwen<sup>1</sup>\*, TORIDE, Nobuo<sup>1</sup>

#### <sup>1</sup> 三重大学大学院生物資源学研究科

<sup>1</sup>Graduate school of Bioresources, Mie University

The fate and transport of contaminants in soils is a function of not only the fluid flow rate, but also of a range of possible geochemical reactions, including changes in pH. A good example is the transport of solutes in volcanic-ash soils. These soils typically possess a high buffering capacity (i.e., an ability to resist changes in the pH of the soil solution). In particular pH ranges, this capacity is reflected by an increase in negatively charged sites during infiltration of relatively alkaline solutions, and an increase in positively charge sites in case of acid solutions. Hence, values of the cation exchange capacity (CEC) and anion exchange capacity (AEC) can also change, which in turn leads to different sorption behavior. In this study, the soil buffering capacity and adsorption properties were evaluated using a variable charge model describing the pH-dependent charges. Simulations were carried out of two transport scenarios involving cation and anion exchange following the infiltration of alkaline and acid solutions into an initially pH neutral environment. Cation and anion concentrations and changes in the soil solution pH were evaluated using the HP1 simulator. Although the transport scenarios were mostly hypothetical, results showed correct modeling representations of the adsorption dynamics under different pH conditions. The applied approach provides considerable potential for simulating chemical transport in variable-charge soils.

キーワード: pH 依存荷電, 溶質移動, 緩衝能, HP1, 黒ボク土 Keywords: pH dependent charge, solute trasport, buffering capacity, HP1, Andisol

(May 20-25 2012 at Makuhari, Chiba, Japan)

©2012. Japan Geoscience Union. All Rights Reserved.

AGE04-19





時間:5月20日16:15-16:30

# Translocation of Fukushima driven 137Cs and 134Cs in forest organic soil layer Translocation of Fukushima driven 137Cs and 134Cs in forest organic soil layer

Teramage Mengistu<sup>1\*</sup>, Yuichi Onda<sup>1</sup>, Hiroaki Kato<sup>1</sup>, Takashi Gomi<sup>2</sup> MENGISTU, Teramage<sup>1\*</sup>, ONDA, Yuichi<sup>1</sup>, KATO, Hiroaki<sup>1</sup>, Takashi Gomi<sup>2</sup>

<sup>1</sup>Faculty of Life and Environmental Sciences, University of Tsukuba, <sup>2</sup>Tokyo University of Agriculture and Technology <sup>1</sup>Faculty of Life and Environmental Sciences, University of Tsukuba, <sup>2</sup>Tokyo University of Agriculture and Technology

After the Fukushima power plant accident (11 March 2011) a huge amount of radionuclide materials were released. Its distribution and deposition pattern varies depending on the distance from the power plant, weather condition following the accident, topographic features, land cover types and the like. Forest land cover plays a great role on the distribution and deposition pattern of the radionuclide materials mainly by trapping and holding in canopy. Litter, wet and dry fall forms are the major transfer pathways that canopy trapped-radionuclide to reach forest floor. Studies have been carried out on the migration and related behavior of 134Cs and 137Cs in forest soil layers following the Chernobyl accident. However, a litter-fed continuum was not included in the process while it is known as major provider of radionuclide to forest floor. Therefore for better understanding of the movement of these radionuclides at least a part from the entire journey, litter-fed continuum has to be enclosed as radioactive recharger to forest organic soil layer. Hence, soil and litter samples are being sampled in Karassawa forest mountain chain, located ca.160 km away from the crippled power plant in Tochigi prefecture. The O-horizon is divided in to three major sub-layers (Ol, Of and Oh) according to their status of decomposition. Radionuclide activities in both soil and litter samples were quantified by using gamma ray spectrometry. All the values of the radionuclides were corrected for decay back to 20 May 2011 to analyze only the dynamic of time-dependent down ward velocities at different soil organic layers. Results revealed that the ratio of 134Cs to 137Cs in litter was 1.00 and in the absence of soil erosion scenario, litter has contributed 71% of 137Cs and 97.8% of 134Cs to their respective total soil inventories. This makes litter the main conveyor of atmospheric radionulides to forest soil. Since 137Cs has Chernobyl remnant in the soil, it has been detected up to 30 cm soil depth and has shown relatively faster downward velocity as determined based on its relaxation depth. Whereas 134Cs is totally originated from Fukushima accident and its depth is limited to upper10 cm soil layer with 1.6 cm v-1 downward velocity. A continuum translocation of the radionuclides in different parts of O-horizons that includes litter as year-round sources of radioactivity is under investigation.

 $\neq - \nabla - F$ : Cs-137, Cs-134, radionuclide, litter-fed, organic soil horizon Keywords: Cs-137, Cs-134, radionuclide, litter-fed, organic soil horizon

(May 20-25 2012 at Makuhari, Chiba, Japan)

©2012. Japan Geoscience Union. All Rights Reserved.



会場:コンベンションホール

時間:5月20日17:15-18:30

# 武蔵野台地における地質条件を反映した地下の熱伝導率と地下水流動の検討 Geothermal property and groundwater flow estimated from the lithology in the late Pleistocene terrace area, Tokyo, Japan

#### 船引 彩子<sup>1\*</sup>, 高野洋一<sup>1</sup>, 竹村 貴人<sup>1</sup>, 濱本 昌一郎<sup>2</sup>, 小松 登志子<sup>2</sup> FUNABIKI, Ayako<sup>1\*</sup>, TAKANO Yoichi<sup>1</sup>, TAKEMURA, Takato<sup>1</sup>, HAMAMOTO, Shoichiro<sup>2</sup>, KOMATSU, Toshiko<sup>2</sup>

#### 1日本大学文理学部,2埼玉大学大学院理工学研究科

<sup>1</sup>College of Humanities and Sciences, Nihon University, <sup>2</sup>Graduate School of Science and Engineering, Saitama University

#### Introduction

The ground source heat pump (GSHP) is a highly efficient and renewable energy technology for space heating and cooling, with benefits including energy conservation and reduction in greenhouse gases emission. After the Great Japan Earthquake and following nuclear disasters, GSHP is getting noticed by media and some local governments are introducing GSHP.

On the other hand, the GSHP installation under the ground might enhance pollutions in geo- heat environment or change groundwater flow due to thermal disturbance released from GSHP. In this study, the effect of the GSHP was estimated based on the 3D geological model in the Su Tokyo.

Geological model

The Tokyo metropolitan area is surrounded by the Late Pleistocene terraces called Musashino uplands. These areas are densely populated residential area. The Shimosueyohi surface is one of these terraces, which was formed along the Tama River, during the last deglacial period.

The CRE-NUCHS-1 core (Funabiki et al., 2011) was obtained from this area to know the lithology, heat transfer coefficiency and chemical characteristics of the sediments. In this study, we collected borehole data logs within 5km square surrounding the core site, and created the 3 dimensional geological model. The lithology of this area consists of the Pleistocene Kazusa Group, terrace gravels, and volcanic ash layer called Kanto loam, in ascending order. The terrace gravel layer is located mainly beneath the Kanda, Kitazawa, and Karasuyama Rivers. These rivers flow parallel with the Tama River. At the center of the terraces, Kanto loam covered the Kazusa Group without terrace gravel.

Geothemal disturbance and groundwater flow

Using the geological model, heat transfer coefficiency and groundwater flow velocity was calculated. In areas with thick terrace gravels, the heat transfer coefficient is high and groundwater flow is relatively fast. Since the terrace gravel is located at relatively shallower level (8-20m in depth), its thickness is one of the elements to affect the geothermal disturbance and groundwater flow in this area.

#### Acknowledgement

This work was supported by the Core Research Evolutional Science and Technology (CREST) project of Japan Science and Technology Agency (JST).

#### Reference

Funabiki et al., (2011) Sedimentary facies and physical properties of the sediment core CRE-NUCHS-1 in Setagaya district, Tokyo, central Japan. Abstracts (Section B) for 2011 joint annual meeting of Japan Association of Mineralogical Sciences and the Geological Society of Japan.

#### キーワード: 地下熱汚染, 地下水, 熱伝導率, 段丘礫層

Keywords: Geothermal disturbance, Groundwater, Heat transfer coefficient, Terrace gravel

(May 20-25 2012 at Makuhari, Chiba, Japan)

©2012. Japan Geoscience Union. All Rights Reserved.



AGE04-P02 会場:コンベンションホール

Numerical Analysis of Changes in Ground Temperature Caused by Ground Source Heat Pump System using HYDRUS Numerical Analysis of Changes in Ground Temperature Caused by Ground Source Heat Pump System using HYDRUS

武藤 啓<sup>1\*</sup>, 斎藤 広隆<sup>1</sup>, 森谷 慈宙<sup>1</sup>, 向後 雄二<sup>1</sup> MUTO, Hiromu<sup>1\*</sup>, Hirotaka Saito<sup>1</sup>, Shigeoki Moritani<sup>1</sup>, Yuji Kohgo<sup>1</sup>

<sup>1</sup>Tokyo University of Agriculture and Technology, CREST, JST <sup>1</sup>Tokyo University of Agriculture and Technology, CREST, JST

Ground source heat pump systems (GSHP) that use ground or groundwater as a heat source can achieve much higher coefficient of performance (COP) than conventional air source heat pump systems because the temperature of the ground is generally much more stable than that of the air. Heat energy in the ground is then viewed as one of the renewable energy sources. GSHP has been receiving great interests among countries in North America and Western Europe, as well as some developed countries in Asia because it can potentially reduce energy consumption and greenhouse gas emission. While GSHP can inject heat from the buildings to the ground for cooling during the summer, it can pump heat stored in the ground for heating during the winter. Although it is rarely considered, installing too many GSHP systems nearby and/or running GSHP systems for long time may disturb the ground heat source. As some physical, chemical, and biological properties of the ground and groundwater are temperature dependent, this can eventually affect groundwater quality.

The effect of heat injection and pumping on the ground and groundwater temperatures therefore needs to be accurately quantified for assessing environmental impacts. Although there have been a number of studies predicting GSHP heat injection and pumping rates, their goals were usually to design optimum GSHP systems. The main objective of this study was to develop a model that allows predicting not only ground and groundwater temperatures but also changes in physical, chemical, and biological properties with GSHP under operation.

In this particular study, we used HYDRUS software to simulate heat exchange and transfer processes in the ground for a vertical-loop closed GSHP system. HYDRUS allows one to simulate variably-saturated water flow and solute and heat transport in porous media numerically in two- and three-dimensional domains with great flexibility in defining boundary conditions. At first, for model verification, changes in ground temperatures measured at every 5-m in the 50-m observation well installed 3.7 m from the 50-m long heat exchange boreholes, in which polyethylene heat exchanger tubes had been installed, were predicted in response to Thermal Response Test (TRT) conducted at our study site. Then, heat exchange and transfer processes for the vertical closed-loop GSHP systems were simulated to predict changes in ground and groundwater temperatures using three-dimensional domains. In this simulation, inside the polyethylene heat exchanger tube and the tube itself were assumed to be porous media. Very high hydraulic conductivity was assigned to the former, while very low hydraulic conductivity was assigned for the latter so that there would be only negligible water exchange between the ground and the heat exchange tube. This study demonstrated that HYDRUS was a very effective tool to assess the environmental impact, especially the temperature changes, when GSHP systems were used for injecting heat to the ground and pumping heat from the ground.

(May 20-25 2012 at Makuhari, Chiba, Japan)

©2012. Japan Geoscience Union. All Rights Reserved.



AGE04-P03 会場:コンベンションホール

単粒・団粒構造を有する土壌の熱特性 : 粒径および形状による影響 Thermal Properties of Non-aggregated and Aggregated Soils: Effects of Particle Size and Shape

鴨志田 剛久<sup>1\*</sup>, 濱本 昌一郎<sup>1</sup>, 川本 健<sup>1</sup>, 榊 利博<sup>2</sup>, 小松 登志子<sup>1</sup> KAMOSHIDA, Takahisa<sup>1\*</sup>, HAMAMOTO, Shoichiro<sup>1</sup>, KAWAMOTO, Ken<sup>1</sup>, Sakaki Toshihiro<sup>2</sup>, KOMATSU, Toshiko<sup>1</sup>

1 埼玉大学大学院理工学研究科, 2 放射性廃棄物管理共同組合

<sup>1</sup>Graduate Schol of Sience and Engineering, Saitama University, <sup>2</sup>National Cooperative for the Disposal of Radioactive Waste

土壌の熱特性(熱伝導率、熱容量)は廃棄物処分場や、熱処理技術による汚染土壌の除去などの熱移動過程を理解す るために非常に重要である。

これまで様々な土壌において、水分状態や締固め度などの熱特性に対する影響は研究されてきた。しかし、土粒子の 粒径や形状などのミクロな視点で熱特性との関係を記した研究は少ない。粒径や形状は土壌の充填構造(固相の屈曲度、 接触数)に大きな影響を与えている。

本研究は異なる粒径や形状の単粒・団粒土を用い、様々な水分条件で熱特性を測定する。ミクロな視点で土壌の間隙 構造を調べるためにX線CT装置を用いた。石英のような試料の鉱物組成の測定も行った。異なる水分状態で土壌の構 造と鉱物組成がどのように土壌の熱特性に関係しているのか研究することが本研究の目的である。

キーワード: 熱特性, 熱伝導率, 土粒子粒径, 土粒子形状, 土壌間隙構造, 水分状態 Keywords: Thermal property, Thermal conductivity, Particles size, Particle shape, Soil-pore structure, Moisture condition

(May 20-25 2012 at Makuhari, Chiba, Japan)

©2012. Japan Geoscience Union. All Rights Reserved.





時間:5月20日17:15-18:30

# 放棄された開放投棄地内の埋立ガスについて:スリランカ中央州・ウダパラータ/ガ ンポラサイトにおける研究事例 Landfill Gases at an Abandoned Open Dump: A Case Study from Udapalatha/Gampola

Site in the Central Province of Sri Lanka

小出 隆広<sup>1\*</sup>, 長森正尚<sup>2</sup>, WIJEWARDANE K. Nuwan<sup>3</sup>, 渡辺洋一<sup>2</sup>, 磯部友護<sup>2</sup>, MOWJOOD M.I.M<sup>4</sup>, 川本健<sup>5</sup> KOIDE, Takahiro<sup>1\*</sup>, NAGAMORI, Masanao<sup>2</sup>, WIJEWARDANE, K. Nuwan<sup>3</sup>, WATANABE, Yoichi<sup>2</sup>, ISOBE, Yugo<sup>2</sup>, MOWJOOD, M.I.M<sup>4</sup>, KAWAMOTO, Ken<sup>5</sup>

#### <sup>1</sup> 埼玉大学環境科学研究センター、<sup>2</sup> 環境科学国際センター、<sup>3</sup> ペラデニヤ大学大学院農学科、<sup>4</sup> ペラデニヤ大学農業工学科、 <sup>5</sup> 埼玉大学大学院理工学研究科

<sup>1</sup>Institute for Environmental Science and Technology, Saitama University, <sup>2</sup>Center for Environmental Science in Saitama, <sup>3</sup>Postgraduate Institute of Agriculture, University of Peradeniya, <sup>4</sup>Department of Agric. Engineering, University of Peradeniya, <sup>5</sup>Graduate School of Science and Engineering, Saitama University

Haphazard dumping of the municipal solid waste mostly observed in developing countries, where the waste is dumped in an uncontrolled manner. Although landfill gas is an important factor which causes odor and firing and indicates stability of the waste, there are very limited studies on the uncontrolled open dumps. In this study, landfill gas samples at 1 m depth from an abandoned open dump in Udapalatha (N 7° 09', E 80° 35') in the Central Province of Sri Lanka were collected on the end of November 2011 and the typical landfill gas composition such as  $O_2$ ,  $N_2$ ,  $CH_4$ ,  $CO_2$ ,  $H_2$ ,  $H_2S$ , and  $N_2O$  were measured. Buried waste samples at 1 m depth were also taken from the site and organic carbon and nitrogen contents in the residue (smaller than 2 mm) were measured. The samples were taken from some marked plots inside the dump with waste ages of around 0.5 and 7 years (AOD<sub>0.5</sub> and AOD<sub>7</sub>) and outside intact. For comparison, landfill gas samples were also taken from another open dumping, Gohagoda (N 7° 19', E 80° 37') and an engineered landfill in Nuwara-Eliya (N 6° 58', E 80° 48'), those are under operation, in the same province.

Measured CH<sub>4</sub> concentration for AOD<sub>0.5</sub> and AOD<sub>7</sub> ranged in 19-58 % and 0-12 %, respectively, suggesting that the dumped waste at 1 m depth was in the process to be the 'stabilization phase', where the CH<sub>4</sub> concentration is normally less than 45 %, at least 7 years after dumping. This is likely to be a much shorter time period to reach the phase after dumping than those in mid-latitude regions (typically in several decades). Measured CH<sub>4</sub> concentration for both Gohagoda and Nuwara-Eliya ranged in 56-57 %, suggesting that the waste inside were not stabilized. The carbon contents in the waste residue in AOD<sub>0.5</sub> and AOD<sub>7</sub> were 151 and 29 mg g<sup>-1</sup>, respectively, implying that high waste decomposition and leaching of organic compounds might be enhanced due to high temperature and precipitation at the site. A further study for the landfill gas and waste quality in the deeper layer is required to judge whether whole of the dumpsite had reached the stabilization phase rapidly. Besides, relatively high values of N<sub>2</sub>O concentration were observed in some plots at AOD<sub>7</sub> (95 and 39 ppmv), suggesting that nitrification was stimulated due to time-dependent aerobic conditioning in the 1 m depth (measured O<sub>2</sub> concentration for the plots ranged in 13-18%). This indicates that nutrient leaching through runoff and surface water might give an impact to groundwater environment at open dump sites even in the stabilization phase.

キーワード: 埋立ガス, 栄養塩流出, 開放投棄地, 有機炭素, スリランカ, ゴミの分解 Keywords: landfill gas, nutrient leaching, open dump, organic carbon, Sri Lanka, waste decomposition

(May 20-25 2012 at Makuhari, Chiba, Japan)

©2012. Japan Geoscience Union. All Rights Reserved.



AGE04-P05 会

会場:コンベンションホール

時間:5月20日17:15-18:30

# ガス・熱輸送係数に土壌水分ヒステリシスが及ぼす影響 Effects of soil-water retention hysteresis on gas and heat transport parameters

#### 笹沼 公美<sup>1\*</sup>, 濱本 昌一郎<sup>1</sup>, 川本 健<sup>1</sup>, 小松 登志子<sup>1</sup>, 榊 利博<sup>2</sup> SASANUMA, Kumi<sup>1\*</sup>, HAMAMOTO, Shoichiro<sup>1</sup>, KAWAMOTO, Ken<sup>1</sup>, KOMATSU, Toshiko<sup>1</sup>, Sakaki Toshihiro<sup>2</sup>

<sup>1</sup> 埼玉大学大学院, <sup>2</sup>National Cooperative for the Disposal of Radioactive Waste

<sup>1</sup>Graduate School of Science and Engineering, Saitama University, <sup>2</sup>National Cooperative for the Disposal of Radioactive Waste

Knowledge of soil-gas and heat transport parameters is essential for understanding and simulating behaviors of greenhouse/toxic gases and changes in soil temperature at landfill sites. Degree of water-saturation at different water potentials (i.e., water retention characteristic) highly affects these gas and heat transport parameters. In this study, the effects of water retention hysteresis on the soil-gas diffusion coefficient ( $D_p$ ), air permeability ( $k_a$ ), and thermal conductivity ( $K_T$ ) were investigated. Different sand particle size fractions with different particle shapes were used for measuring gas and heat transport parameters. The soil-water retention hysteresis highly affected the gas transport parameters, showing higher  $D_p$  and  $k_a$  values for the wetting processes than those for drying processes at the same air content. This suggests that the more continuous air-filled pore-networks in the wetting processes enhanced diffusive and advective gas transport. As compared to gas transport parameters, the effect of soil water retention hysteresis on the K<sub>T</sub> was insignificant for all sand materials.

キーワード: 土壌水分ヒステリシス, ガス輸送係数, 熱輸送係数

Keywords: soil-water retention hysteresis, gas transport parameter, heat transport parameter

(May 20-25 2012 at Makuhari, Chiba, Japan)

©2012. Japan Geoscience Union. All Rights Reserved.



AGE04-P06

会場:コンベンションホール

### 5 線熱パルスセンサーを用いた飽和・不飽和水分フラックスの推定 Estimation of Water Flux in Variably Saturated Soil with a Penta-Needle Heat Pulse Probe

坂井 勝<sup>1\*</sup>, 加藤 薫<sup>2</sup>, スコット ジョーンズ<sup>3</sup> SAKAI, Masaru<sup>1\*</sup>, KATO, Kaoru<sup>2</sup>, JONES, Scott B.<sup>3</sup>

<sup>1</sup> 三重大学大学院生物資源学研究科, <sup>2</sup> 三重大学生物資源学部, <sup>3</sup> ユタ州立大学 植物・土壌・気象学科 <sup>1</sup>Graduate school of Bioresources, Mie University, <sup>2</sup>Faculty of Bioresources, Mie University, <sup>3</sup>Department of Plants, Soils and Climate

The penta-needle heat pulse probe (PHPP) employs a central heater needle surrounded by an orthogonal arrangement of four thermistor needles. By inversely fitting an analytical solution for two-dimensional heat transport with an infinite line source, both components of the flux in a plane normal to the axis of the PHPP needles, Jx and Jy, thermal conductivity, and thermal diffusivity can be estimated. Using estimated Jx and Jy, water flux magnitude and direction can also be calculated. In this study, the applicability of PHPP estimations was tested in both of saturated and unsaturated water flows in sand. Laboratory column experiments under steady-state saturated (flux range of 180-430 cm/d) and unsaturated (1.9-130 cm/d) water flow conditions were conducted. Two PHPPs were installed with orientations to yield water flow directions of  $30^{\circ}$  and  $45^{\circ}$ . In case of saturated flow condition, estimated Jx and Jy agreed well with measured water fluxes (less than 25 % relative errors), resulting in good estimations of water flow magnitudes and directions. In case of unsaturated flow condition, water fluxes estimated by PHPP with  $30^{\circ}$  agreed well with measured flux. However, one component (Jx) from PHPP with  $45^{\circ}$  showed a constant discrepancy (-55 cm/d) in any flow rates. This result indicates that differences of constant resistance between sand and needle, heterogeneity of the sand-water-air system, and heterogeneity of microscopic unsaturated flow in measurement area resulting from water content changes ( $0.38 \text{ cm}^3/\text{cm}^3$  for saturated flow to  $0.10 \text{ cm}^3/\text{cm}^3$  for unsaturated flow) affect PHPP estimations.

(May 20-25 2012 at Makuhari, Chiba, Japan)

©2012. Japan Geoscience Union. All Rights Reserved.



AGE04-P07

会場:コンベンションホール

時間:5月20日17:15-18:30

# 人工マクロポアによる湿潤領域の数値シミュレーション Numerical simulation of wetting zones generated by artificial macropores

末継 淳<sup>1\*</sup>, 森 也寸志<sup>1</sup> SUETSUGU, Atsushi<sup>1\*</sup>, MORI, Yasushi<sup>1</sup>

1 岡山大学環境理工学部

<sup>1</sup>Fclt Environ Sci & Tech, Okayama Univ.

はじめに

土壌中のマクロポアは歴史的に認識されてきた(例えば Schumacher, 1864)。マクロポアの保水性は、毛管圧を用いて 定量的に記述されてきた(例えば Nelson & Baver, 1940)が、マクロポア質土壌を介した輸送現象は未だに地球科学にお ける研究課題の1つである。マクロポア質土壌における層流は、二重間隙モデル(Gerke & van Genuchten, 1993)などに よって推定されている。一方、マクロポア中の速い流れを推定するためには、土壌中のマクロポアの非破壊測定技術に よる可視化(例えば、Capowiez 6, 2011)、マクロポア体積の定量(例えば Nakashima & Kamitani, 2007)、およびマクロ ポア質土壌における輸送パラメータの定量的評価(Elliot 6, 2010)などが必要である。このような土壌マクロポア評価 のためのツールが発展するとともに、マクロポアによって生成される自然のプロセスを活用するための様々な取組が行 われている。Shipitalo と Gibbs (2000)はミミズの巣穴のネットワークを介した排水処理法を提案した。Hirth 6 (2005) は土壌にライグラス幼苗を導入するための人工バイオポアを開発している。著者らは、地中の流れを促進するための人 エマクロポアを開発した。この人工マクロポアは、細い(直径約 1cm)のオーガーホールを粗い繊維材料で満たしたも のである(森、2009)。繊維材料を充填することにより、マクロポアの壁面の浸食軽減が期待される。マクロポア中の急 速な流れは充填材によって緩和され、地中の湿潤領域を拡大させる。このような効果は、土壌汚染物質の浸出、バイオ レメディエーション、炭素貯留などで有用である。本研究では、人工マクロポアによって形成される土壌中の湿潤領域 を評価するために、Hydrus2D(PC-Progress, s.r.o.)を用いた数値シミュレーションを2種の降雨強度(2、20mm/hr)と 3種の斜面勾配(0、5、10度)のもとで行った。

方法

人工マクロポアの適用対象として、表層にクラストが形成されたローム質土壌を想定した計算を行った。土壌の透水係数は 5.56\*10<sup>-7</sup> m/s(約2mm/hr)とした。人工マクロポアの充填剤には爆砕竹を用いることを想定した。この充填剤の 飽和透水係数は 7.00\*10<sup>-3</sup> m/s(定水位頭法による実測値)に設定した。また、Hydrus2Dによって表面流をシミュレートするために、2種のアプローチを採用した。

(1) Hydrus2D で湛水部を表現する仮想の層を導入する方法

実際の地表面の上部に湛水のための仮想の層(Rassam ら, 2003)を設けた。この層の飽和透水係数は、流れの遅滞を 避けるために 5 m/s とした。計算対象の地形は、人工マクロポアの設置に理想的と考えられる谷状とした。

(2) Hydrus2D 用の地表流計算モジュールを使った方法

Hydrus2D 用の地表流計算モジュールを使った方法(Simunek, 2003; Kohne ら, 2011)では、湛水部の変動を波動関数 で近似し、地表面での摩擦をマニングの経験式で求める。マニングの粗度係数は、下層植生が発達した森林を想定して 0.030とした。シミュレーション対象とする地形は、このアプローチのために単一の斜面に簡素化した。土壌の保水性・ 透水性を記述するパラメータは、正圧時の含水率変動を抑えるために最適化し直した。

結果と考察

20 mm/hr の降雨強度では、人工的マクロポア周囲に湿潤領域が形成された(Figure 1)。谷状地形でも単一の傾斜面で も、湿潤領域の幅は約140 cm であった。水平な土地では人工マクロポアによる下方浸透効果は限定的であった。2 mm/hr の降雨強度では人工マクロポアによる効果は認められなかった。これらの結果から、人工マクロポアの適切な間隔は、緩 やかな傾斜を持つクラスト化したローム質土壌において、140 cm 未満とする必要があることが示された。より現実的な 地形での推定は、COMSOLを使用して行う予定である。

キーワード: 人工マクロポア, ハイドラス, 炭素固定, 溶脱, 湿潤領域, 数値シミュレーション Keywords: artificial macropore, Hydrus, carbon sequestration, leaching, wetting zone, numerical simulation

# Japan Geoscience Union Meeting 2012 (May 20-25 2012 at Makuhari, Chiba, Japan)


©2012. Japan Geoscience Union. All Rights Reserved.



AGE04-P07

会場:コンベンションホール

時間:5月20日17:15-18:30



(May 20-25 2012 at Makuhari, Chiba, Japan)

©2012. Japan Geoscience Union. All Rights Reserved.



AGE04-P08

会場:コンベンションホール

# 人工マクロポアが土壌中の有機物量に及ぼす影響 The Effect of Artificial Macropores on the Amount of Organic Matters in soils

## 山本 哲也 <sup>1</sup>\*, 森 也寸志 <sup>2</sup>, 森澤太平 <sup>1</sup>, 末継淳 <sup>2</sup>

YAMAMOTO, Tetsuya<sup>1\*</sup>, MORI, Yasushi<sup>2</sup>, Morisawa Taihei<sup>1</sup>, Suetsugu Atsushi<sup>2</sup>

#### 1島根大学大学院生物資源科学研究科,2岡山大学大学院環境学研究科

<sup>1</sup>Graduate School of Life and Environmental Science, Shimane University, <sup>2</sup>Graduate School of Environmental Science, Okayama University

#### I. Introduction

Reclamation of impervious soils is desirable, because soil erosion by surface runoff may have unfavorable effects on environments (e.g. nutrient loss from soils, eutrophication of downstream lakes). In this study, we scrutinized the effect of an artificial macropore system, i.e., a technique for permeability control, on the amount of organic matters in soils.

II. Experimental method

We installed the artificial macropores at an inclined site with red-yellow soil in Matsue Experimental Station of Shimane University, Japan. The adjacent plot without the artificial macropores was also monitored as a control plot. Total carbon (TC) and water content of soil samples, and ion concentration of infiltrated water samples were measured for both plots.

III. Results and discussion

Temporal variation in TC of the soil showed a trend of slight reduction at the treated plot. Cumulative amount of NO\_3<sup>-</sup> in the infiltrated water was greater in the treated plot than the control, while that of NH\_4<sup>+</sup> + was high in the control. The scatter diagram of Cl<sup>-</sup> concentration of the infiltrated water versus cumulative rainfall during the interval of sampling suggested three categories of chloride dynamics (A, B, and C). At high cumulative rainfall, data from both the plots were laid in the same area (A) of the diagram. In contrast, when there was little rainfall, data from the treated and the control plot were classified into B and C, respectively. The gradient in the scatter diagram for B is similar to that of A, which indicates high efficiency of infiltration by the artificial macropores. Based on the results, we concluded that the artificial macropore system had promoted digestion of soil organic matter and leaching of NO\_3<sup>-</sup> through nitrification.

キーワード:環境修復,マクロポア,浸透現象

Keywords: environmental restoration, macropore, infiltration

(May 20-25 2012 at Makuhari, Chiba, Japan)

©2012. Japan Geoscience Union. All Rights Reserved.



AGE04-P09

会場:コンベンションホール

# 微生物生息および土壌環境因子に基づく VOCs バイオレメディエーションの評価 Assessment of VOCs Bioremediation Considering Microbial Inhabitation and Soil Environmental Factors

吉川 美穂<sup>1\*</sup>, 竹内美緒<sup>2</sup>, 張銘<sup>2</sup>, 駒井武<sup>2</sup> YOSHIKAWA, Miho<sup>1\*</sup>, TAKEUCHI Mio<sup>2</sup>, ZHANG Ming<sup>2</sup>, KOMAI Takeshi<sup>2</sup>

<sup>1</sup> ケミカルグラウト(株),<sup>2</sup> 産業技術総合研究所 <sup>1</sup>Chemical Grouting Co., LTD, <sup>2</sup>AIST

Volatile organic compounds (VOCs) like tetrachloroethene (PCE) and trichloroethene (TCE) spread throughout the fields in Japan, which causes significant problem of soil and water pollution. PCE and TCE are biotic or abiotic decomposable pollutant. In recent years, bioremediation, purification method utilizing microbial metabolism, has become a remarkable technique due to its low-cost and environmental friendly points.

PCE and TCE can be entirely decomposed to ethen only by *Dehalococcoides*, through dichloroethene (DCE) and vinyl chloride (VC); *Dehalococcoides* is key microbes for the bioremediation. Inhabitation of *Dehalococcoides* in polluted sites is essential for in-situ bioremediation, especially biostimulation, while the distribution of the microbes and the environmental factors constraining microbial activities have not been elucidated.

To investigate the *Dehalococcoides* inhabitation and environmental factors like soil organic carbon, undisturbed cores including sandy and clayey soils were taken from several polluted sites. The cores were divided by soil texture, and the microbes and the factor items in the divided samples were analyzed.

The factor items were categorized into some groups related to anaerobic conditions, energy source, nutrients, osmotic pressure, and so forth. As an example, soil organic carbon was considered to affect appropriate anaerobic conditions, energy source, and nutrients during reductive bioremediation. The feasibility of the bioremediation was assessed based on a series of experimental data and considerable affecting items.

キーワード: VOCs, Dehalococcoides, バイオレメディエーション, 環境因子, 土壌有機炭素 Keywords: VOCs, Dehalococcoides, Bioremediation, Environmental factor, Soil organic carbon

(May 20-25 2012 at Makuhari, Chiba, Japan)

©2012. Japan Geoscience Union. All Rights Reserved.



AGE04-P10

会場:コンベンションホール

#### クロロエチレン類の原位置バイオレメディエーションにおける進展と制限要因 Advances in and Limitations Associated with In-Situ Bioremediation of Chlorinated Solvents

張 銘<sup>1\*</sup>, 吉川 美穂<sup>2</sup>, 竹内 美緒<sup>1</sup>, 駒井 武<sup>1</sup> ZHANG, Ming<sup>1\*</sup>, YOSHIKAWA, Miho<sup>2</sup>, TAKEUCHI, Mio<sup>1</sup>, KOMAI, Takeshi<sup>1</sup>

<sup>1</sup> 産総研,<sup>2</sup> ケミカルグラウト株式会社 <sup>1</sup>AIST, <sup>2</sup>Chemical Grouting Co., LTD


Chlorinated solvents, like perchloroethene (PCE) and trichloroethene (TCE), have been widely used by many industries, especially in developed countries like Japan. Because of their wide applications, lack of proper regulation, poor handing, storage and disposal practices in the past, chlorinated solvents have become a type of the most prevalent contaminants for soil and groundwater pollution. In recent years, the environmental concern and interest is growing for bioremediation of such chlorinated solvents, commonly called VOCs in Japan, in soil and groundwater including aquatards. Research works in the recent decades have demonstrated 3 types of biodegradation resulting in degradation of VOCs.

In this presentation, the 3 types of bioremediation, specifically reductive dechlorination, cometabolism and direct oxidation together with some recent advances in bioremediation are overviewed. The overview presented the current research trend in understanding the mechanisms of biodegradation with regard to in situ applications, including potential application to aquatards. Limiting factors in bioremediation are examined from biochemical, geochemical and hydro-geological aspects. In addition, the fusion of technologies that could be used to enhance or accelerate the bioremediation are discussed and proposed.

キーワード: バイオレメディエーション, VOCs, 還元的脱塩素分解, 共代謝, 直接酸化, 制限要因 Keywords: Biodegradation, VOCs, Reductive Dechlorination, Cometabolism, Direct Oxidation, Limiting Factors

(May 20-25 2012 at Makuhari, Chiba, Japan)

©2012. Japan Geoscience Union. All Rights Reserved.





時間:5月20日17:15-18:30

# 発光バクテリアを用いたバイオアッセイによる土壌汚染評価手法の開発 - 土壌溶出 成分の影響 -

Development of evaluation method on soil pollution by luminous bacteria -Effects of elution components of soil-

杉田 創<sup>1</sup>\*, 駒井 武<sup>1</sup>, 井本 由香利<sup>1</sup> SUGITA, Hajime<sup>1</sup>\*, Takeshi Komai<sup>1</sup>, Yukari Imoto<sup>1</sup>

<sup>1</sup>(独)産業技術総合研究所 <sup>1</sup>AIST, Japan

近年、重金属類や揮発性有機塩素化合物等による土壌汚染が顕在化しており、社会的にも土壌汚染の調査・対策等が求められ、汚染物質の簡易検出技術や急性毒性評価手法として、発光バクテリアを用いたバイオアッセイが注目されつつある。しかしながら、バイオアッセイを適応させる汚染土壌の抽出液には、汚染物質以外にも各土壌の構成成分が溶出しており、これら諸成分の影響についてあらかじめ評価を行っておくことが必要不可欠である。そこで、本研究では土壌から溶出する主要な成分としてアルカリ金属イオンやアルカリ土類金属イオンおよび各種陰イオン成分に加えて、AI、Si、Feの各溶存成分に着目し、これら各成分が発光バクテリアの発光強度に及ぼす影響を実験的に検討した結果を報告する。

キーワード: バイオアッセイ, 発光バクテリア, 土壌汚染評価手法, 土壌溶出成分 Keywords: bioassay, luminous bacteria, soil pollution evaluation method, soil elution components

(May 20-25 2012 at Makuhari, Chiba, Japan)

©2012. Japan Geoscience Union. All Rights Reserved.





時間:5月20日17:15-18:30

Heavy Metal Removal in Landfill Leachate Using Agricultural Waste Materials: A Case Study in Sri Lanka Heavy Metal Removal in Landfill Leachate Using Agricultural Waste Materials: A Case Study in Sri Lanka

Nadeeka Sewwandi Badabadde Gamage<sup>1\*</sup> Nadeeka Sewwandi Badabadde Gamage<sup>1\*</sup>

<sup>1</sup>Graduate student

<sup>1</sup>Graduate student

Heavy Metal Removal in Landfill Leachate Using Agricultural Waste Materials: A Case Study in Sri Lanka

M. I. M. Mowjood2, Meththika Vithanage3, Ken Kawamoto1

1Graduate School of Science and Engineering, Saitama University, Japan

2Department of Agricultural Engineering, University of Peradeniya, Sri Lanka

3Chemical and Environmental Systems Modeling Research Group, Institute of Fundamental Studies, Sri Lanka Abstract

Open dumping of Municipal Solid Waste (MSW) is a common practice and identified as a source of pollution for surface and groundwater resources in Sri Lanka. The objective of this study was to identify the heavy metals in leachate and soils in the vicinity of MSW dump site and to assess locally available agricultural waste materials to use as adsorbents to remediate heavy metals from polluted water. Coconut husk (CH) and saw dust (SD) was used as the adsorbents in the column and field experiments. The influent solutions were introduced from the bottom of the column using a submersible pump. Field experiment was carried out in the selected MSW landfill using concrete cylinders with 0.3 and 3 m in diameter and length, respectively. These were filled with CH and SD. Cadmium and Lead concentrations were measured in influent and effluent with time. Cadmium and Lead was found to be the most critical heavy metals in landfill leachate which possess quality rating scales of 620% and 108% based on the general standards for portable water. Removal efficiencies of both Cd and Pb by CH and SD were >85% at the beginning and decreased with time until the equilibrium is achieved in column experiment. In contrast, at the field, average removal efficiencies of them were >50% which could be due to the presence of other ions, and large particle size and variable concentration of heavy metal in the field. Hence, these agricultural wastes have potential to mitigate heavy metal pollution and more studies are needed to optimise the effective removal and to increase the efficiency of CH and SD.

Key words: coconut husk, dumping site, heavy metals, leachate, saw dust

 $\neq - \nabla - F$ : coconut husk, dumping site, heavy metals, leachate, saw dust Keywords: coconut husk, dumping site, heavy metals, leachate, saw dust

(May 20-25 2012 at Makuhari, Chiba, Japan)

©2012. Japan Geoscience Union. All Rights Reserved.

AGE04-P13 会場:コンベンションホール



時間:5月20日17:15-18:30

Contamination of wetlands through transport of pollutants generated from the municipal solid waste open dumpsite, Kandy, Contamination of wetlands through transport of pollutants generated from the municipal solid waste open dumpsite, Kandy,

Hasintha Wijesekara<sup>1</sup>, Meththika Vithanage<sup>1</sup>, Nadeeka Sewwandi Badabadde Gamage<sup>1\*</sup> WIJESEKARA, Hasintha<sup>1</sup>, Meththika Vithanage<sup>1</sup>, Nadeeka Sewwandi Badabadde Gamage<sup>1\*</sup>

<sup>1</sup>Institute of Fundamental Studies, Kandy Sri Lanka <sup>1</sup>Institute of Fundamental Studies, Kandy Sri Lanka

Nalin de Silva2, and B.F.A. Basnayake3

2Geological Survey and Mines Bureau, Dehiwala, Sri Lanka 3Department of Agricultural Engineering, Faculty of Agriculture, University of Peradeniya, Sri Lanka

Landfill leachate is well reported as a contaminant source polluting surface and ground water. Since the predominant waste disposal method still in Sri Lanka is open dumping which leads to generate significant amount of leachate mostly to nearby water sources. Gohagoda open dump site is one such location at the world heritage city, Kandy, in Sri Lanka. This leachate directly flows to the Mahaweli River which is the main water source for entire province due to absence of proper lining system or any treatment mechanism before disposal. Hence, this study was focused on characterization of leachate generated from Gohagoda dumpsite, assess their spatial and temporal variations, identify subsurface canals and perched water bodies in the wetland system affected by the leachate flow.

Leachate samples were collected monthly for one year from different points of the leachate drainage channel and tested for quality parameters as pH, temperature, EC, TDS, TS, VS, TSS, VSS, BOD5, COD, alkalinity, hardness, nitrates, phosphates, ammonium nitrogen, chloride and heavy metals (Fe, Mn, Zn, Cu, Pb, Ni and Cr). Moreover, 1D and 2D modes of resistivity data were collected from Vertical Electrical Sounding (VES) at the abandoned paddy field at the downstream of the dumpsite, towards the Mahaweli River.

Results demonstrated average values of pH 8.37, BOD5 380 mg/L and COD 1835 mg/L. Nitrate and phosphate seemed to range between 1-765 mg/L and 2-258 mg/L and high levels were observed towards wet season exceeding the allowable limits for wastewater discharge. Some heavy metals were reported in high concentrations such as Zn, Pb, Ni, Cu, Cd and Cr in average concentrations of 0.3710, 0.217, 0.207, 0.135, 0.092 and 0.061 mg/L respectivly. Concentrations were decreasing with the distance from the landfill. Leachate characteristics indicated that the leachate is in the methanogenic phase. VES results revealed that the depth to the bedrock is about 3-5m and bedrock is plunging towards the river with a gentle slope. Further, few subsurface canals were found in the abandoned paddy field area and the leachate flow is mainly confined to the near surface. In addition, no perched water pockets were observed and that may be due to the continuous flow in the subsurface. The results strongly suggest that the leachate generated from Gohogoda dumpsite may pollute the soils and waters in the close by wetland systems and the drinking water sources. The geophysical findings can be effectively used to obtain an understanding of the subsurface flow and transport of the leachate from open landfills without landfill liners.

 $\neq - \neg - arkappa$ : Landfill leachate, subsurface canals, Chemical oxygen Demand Keywords: Landfill leachate, subsurface canals, Chemical oxygen Demand

(May 20-25 2012 at Makuhari, Chiba, Japan)

©2012. Japan Geoscience Union. All Rights Reserved.

AGE04-P14

会場:コンベンションホール



時間:5月20日17:15-18:30

#### EFFECT OF SINGLE-SPECIES SALT SOLUTIONS ON GEOTECHNICAL PROPER-TIES IN BENTONITE EFFECT OF SINGLE-SPECIES SALT SOLUTIONS ON GEOTECHNICAL PROPER-TIES IN BENTONITE

Hafiz Muhammad Awais Rashid<sup>1\*</sup>, KAWAMOTO, Ken<sup>1</sup>, HAMAMOTO, Shoichiro<sup>1</sup>, KOMATSU, Toshiko<sup>1</sup> Hafiz Muhammad Awais Rashid<sup>1\*</sup>, KAWAMOTO, Ken<sup>1</sup>, HAMAMOTO, Shoichiro<sup>1</sup>, KOMATSU, Toshiko<sup>1</sup>

<sup>1</sup>Graduate School of Science and Engineering, Saitama University, <sup>2</sup>Institute for Environmental Science and Technology (IEST), Saitama University

<sup>1</sup>Graduate School of Science and Engineering, Saitama University, <sup>2</sup>Institute for Environmental Science and Technology (IEST), Saitama University

The importance of bentonite in engineered barrier systems is well recognized. This naturally occurring clay has unique properties of swelling on contact with water and very low hydraulic conductivity to liquids. In addition to these, its high cation exchange capacity (CEC), large specific surface area and ability of self-healing has made it a necessary component for the liner system of the modern engineered landfills. However, leachate produced in the landfill due to the biodegradation of waste can react with bentonite chemically and may affect its engineering characteristics. The increase in hydraulic conductivity can cause leachate to enter subsurface and pollute the subsurface environment including ground water table. On the other hand change in liquid limit is an indicative of change in other geotechnical properties including shear strength and swelling behavior of bentonite. Therefore, it is necessary to analyze the effect of chemicals present in landfill leachate on geotechnical properties in bentonite.

This study investigated the individual effect of such chemicals using single-species salt solutions of different cations, concentration and valance on the liquid limit and hydraulic performance of bentonite. A total of thirteen solutions including de-ionized water and three different solution concentrations (0.01M, 0.1M, and 1M) of four major exchangeable cations Na<sup>+</sup>, K<sup>+</sup>, Ca<sup>2+</sup> and Mg<sup>2+</sup> were used in this study.

Liquid limit tests were carried out using all the thirteen type of solutions on sodium bentonite. It was observed that liquid limit decreases with increase in salt concentration. At very high and very low concentrations, both monovalent  $(Na^+, K^+)$  and divalent cations  $(Ca^{2+}, Mg^{2+})$  showed similar liquid limit. However, there is a large difference in liquid limit values for monovalent and divalent cations at intermediate concentrations. Effect of concentration and valance on hydraulic conductivity of bentonite was analyzed using different concentrations of NaCl and intermediate concentrations (0.1M) of all the four cations. It was observed that both concentration and valance have little effect on hydraulic conductivity of bentonite. The results suggested that hydraulic conductivity is likely to be highly controlled by the effective porosity and effective void ratio of bentonite. The tests were run upto 100 days to investigate the effect of time on hydraulic performance of bentonite and it was observed that hydraulic conductivity does not change significantly with time.

 $\neq - \nabla - F$ : Bentonite, Hydraulic Conductivity, Liquid limit, Landfill leachate, Effective void ratio, Effective porosity Keywords: Bentonite, Hydraulic Conductivity, Liquid limit, Landfill leachate, Effective void ratio, Effective porosity

(May 20-25 2012 at Makuhari, Chiba, Japan)

©2012. Japan Geoscience Union. All Rights Reserved.

AGE04-P15

会場:コンベンションホール

時間:5月20日17:15-18:30

Sorption of heavy metals on soil and colloidal solutions and transport facilitated by soil colloids Sorption of heavy metals on soil and colloidal solutions and transport facilitated by soil colloids

Mazhar Nazir<sup>1\*</sup>, KAWAMOTO, Ken<sup>1</sup>, KOMATSU, Toshiko<sup>1</sup>, HAMAMOTO, Shoichiro<sup>1</sup> NAZIR, Mazhar<sup>1\*</sup>, KAWAMOTO, Ken<sup>1</sup>, KOMATSU, Toshiko<sup>1</sup>, HAMAMOTO, Shoichiro<sup>1</sup>

<sup>1</sup>Graduate School of Science and Engineering, Saitama University <sup>1</sup>Graduate School of Science and Engineering, Saitama University

Heavy metals are amongst various contaminants that are released daily in the soil environment as a result of various anthropogenic activities. Soil has the ability to immobilize contaminants like heavy metal ions and sorption is a major process for the retention of heavy metals in soils. However, mobile colloids have strong ability to sorb inorganic (heavy metals, radionuclides etc.) and organic contaminants and transport these contaminants to deeper depths or groundwater. The sorption of heavy metals on soil and colloidal solutions, and transport of heavy metals facilitated by soil colloids were investigated by batch sorption and column transport experiments respectively. Batch sorption experiments of heavy metal, (Cu), were performed on red-yellow soil and colloidal solutions (<1 micro meter size) generated from the red-yellow soil at natural pH and low pH conditions. The results showed that at high concentration range of Cu (10 to 200 mg/L), the sorption capacity ( $K_d$ ) of Cu for the soil was greater than low concentration range (0 to 10 mg/L) and high  $K_d$  values were obtained at natural pH conditions. Similarly, sorption capacity  $(K_d)$  of Cu for colloidal solutions was greater at high concentration range of Cu and natural pH conditions. However, the  $K_d$  values for colloidal solutions were much higher; 10 to 50 fold more than for the red-yellow soil. Therefore, the colloidal solutions have greater sorption affinity for Cu than soil. In column transport experiments, the colloidal fractions played a significant role in transporting Cu and almost 76% of the total applied Cu was transported by soil colloidal fractions. The mobility caused by coarse colloidal fractions (0.2-1 micro meter size) was greater, as 85 % of the total leached Cu was associated to coarse colloidal fractions. Analysis of soil after the column leaching test indicated depth dependent phenomena of Cu distribution in the soil. Therefore, this study concludes that soil colloids play an important role in facilitating heavy metal (Cu) transport through soil which may lead to contamination of groundwater.

 $\neq - \nabla - F$ : Sorption, Heavy metal (Cu), Soil, Colloidal fractions, Sorption capacity, Transport Keywords: Sorption, Heavy metal (Cu), Soil, Colloidal fractions, Sorption capacity, Transport

(May 20-25 2012 at Makuhari, Chiba, Japan)

©2012. Japan Geoscience Union. All Rights Reserved.



AGE04-P16

会場:コンベンションホール

# 撥水性土壌の表面で配向している有機炭素のキャラクタリゼーション Characterization of organic carbons orienting on the surface of water repellent soils

平舘 俊太郎<sup>1</sup>, 川本 健<sup>2\*</sup> HIRADATE, Syuntaro<sup>1</sup>, KAWAMOTO, Ken<sup>2\*</sup>

#### 1 独立行政法人農業環境技術研究所, 2 埼玉大学

<sup>1</sup>National Institute for Agro-Environmental Sciences, <sup>2</sup>Saitama University

Water repellency of soils has been observed in various soil types such as sandy, loamy, clayey, peaty, and volcanic ash soils. Water repellency can have a range of soil hydrological consequences such as reduction of infiltration rates, acceleration of surface runoff and erosion, and occurrence of fingering flow. Therefore, proper managements of the water repellent soils are important for optimizing sustainability and productivity of farming system. In the present study, two water repellent soils were collected from a brown forest soil in Aichi Prefecture and an allophanic volcanic ash soil in Fukushima Prefecture, and the surface orientation of organic carbons on the water repellent soils were characterized by measuring pulse saturation transfer magic angle spinning (PSTMAS) 13C nuclear magnetic resonance (NMR) and cross polarization magic angle spinning (CPMAS) 13C NMR spectra. In PSTMAS spectra, mobile portions of organic carbons are intensified when comparison is made with CPMAS spectra. This phenomenon was confirmed by measuring PSTMAS and CPMAS spectra for silica particle coated with ocdadecyl group and its mixture with dimethylsulfoxide. In the PSTMAS spectra of two repellent soil samples, it was clearly shown that the peaks at around 12 and 23 ppm were intensified, indicating that the intensified carbons are highly mobile and located on the most outer surface of the soil particles. Judging from the chemical shift values of the NMR spectra, the intensified carbons were assigned as aliphatic carbon chains, such as -(CH2)nCH3. In conclusion, at least a part of aliphatic chain would present on the most outer position of the water repellent soils, and they would prevent wetting and water penetration in the soils.

#### キーワード:核磁気共鳴, NMR, 撥水性土壌, 表面配向, 土壌有機物, 土壌有機炭素

Keywords: Nuclear magnetic resonance, NMR, Water repellent soils, Surface orientation, soil organic matter, soil organic carbon

(May 20-25 2012 at Makuhari, Chiba, Japan)

©2012. Japan Geoscience Union. All Rights Reserved.



AGE04-P17 会場:コンベンションホール

時間:5月20日17:15-18:30

## Puの地表出現を遅らせるフェリハイドライト・コロイド Colloidal ferrihydrite retards the appearance of Pu on the Earth's surface

月村 勝宏<sup>1</sup>\*, 鈴木 正哉<sup>1</sup>, 鈴木 庸平<sup>2</sup>, 村上 隆<sup>2</sup> TSUKIMURA, Katsuhiro<sup>1</sup>\*, SUZUKI, Masaya<sup>1</sup>, SUZUKI, Yohey<sup>2</sup>, MURAKAMI, Takashi<sup>2</sup>

1 産業技術総合研究所, 2 東京大学

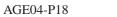
<sup>1</sup>AIST, <sup>2</sup>The University of Tokyo

Radioactive wastes from nuclear power plants must be disposed of safely. A large amount of Pu in the wastes is sorbed to colloidal ferrihydrite and moves in groundwater. This paper describes the behavior of Pu sorbed to colloidal ferrihydrite in nuclear waste disposal sites. When the concentration of ferrihydrite is higher than 10-5 mol Fe /L, most Pu is sorbed to the ferrihydrite. Ferrihydrite persists in groundwater as long as nitrate is present. When the filtration effect of geologic media is small, the gravity moves colloidal ferrihydrite to deep underground; the velocity is 0.12 m/year when the size of ferrihydrite is 70 nm. When the filtration effect is large, ferrihydrite is not transported further. In both the cases, ferrihydrite retards the appearance of Pu on the Earth's surface.

キーワード: コロイド, フェリハイドライト, プルトニウム, 核種移行, 重力効果, 吸着 Keywords: colloid, ferrihydrite, plutonium, transport of radionuclides, gravity effect, sorption

(May 20-25 2012 at Makuhari, Chiba, Japan)

©2012. Japan Geoscience Union. All Rights Reserved.



会場:コンベンションホール

時間:5月20日17:15-18:30

## 日本およびニュージーランドの火山灰土における水分量が撥水性に与える影響 Effect of water content on the soil water repellency for Japanese and New Zealand volcanic ash soils

黒田 卓也<sup>1\*</sup>, Subedi Shaphal<sup>1</sup>, 川本 健<sup>1</sup>, MULLER Karin<sup>3</sup>, B.E. Clothier<sup>4</sup>, 平舘 俊太郎<sup>5</sup>, 濱本 昌一郎<sup>1</sup>, 小松 登志子<sup>1</sup> KURODA, Takuya<sup>1\*</sup>, SUBEDI, Shaphal<sup>1</sup>, KAWAMOTO, Ken<sup>1</sup>, Karin Muller<sup>3</sup>, B.E. Clothier<sup>4</sup>, Syuntaro Hiradate<sup>5</sup>, HAMAMOTO, Shoichiro<sup>1</sup>, KOMATSU, Toshiko<sup>1</sup>

<sup>1</sup> 埼玉大学理工学研究科, <sup>2</sup> 埼玉大学環境科学研究センター, <sup>3</sup>Plant & Food Research Institute, Ruakura Research Centre, East Street, Hamilton 3240, New Zealand, <sup>4</sup>Plant & Food Research Institute, Private Bag 11600, Palmerston North 4442, New Zealand, <sup>5</sup>Biodiversity Division, National Institute for Agro-Environmental Sciences (NIAES)

<sup>1</sup>Graduate School of Science and Engineering, Saitama University, <sup>2</sup>Institute for Environmental Science and Technology, Saitama University, <sup>3</sup>Plant & Food Research Institute, Ruakura Research Centre, East Street, Hamilton 3240, New Zealand, <sup>4</sup>Plant & Food Research Institute, Private Bag 11600, Palmerston North 4442, New Zealand, <sup>5</sup>Biodiversity Division, National Institute for Agro-Environmental Sciences (NIAES)

Water repellency (WR) of soil can induce significant hydraulic problem such as reduced water infiltration, enhanced surface runoff and erosion and the forming of preferential flow patterns in soils. Soil water repellency is reported in many parts of the world at different climatic conditions and soil types. Although WR has been observed in many countries including Japan and New Zealand, relatively few studies evaluated WR of aggregated volcanic ash soils. In the present study, the effects of water content on the water repellency of Japanese and New Zealand volcanic ash soils at different depths were investigated. Secondly, the time dependency of the contact angle in these soils at different water contents was evaluated. The degree of water repellency of the moisture content adjusted samples was assessed with the sessile drop method (SDM), the molarity of ethanol droplet (MED) test and the water drop penetration time (WDPT) test. The degree of WR varied considerably by region and depth. For the Japanese volcanic ash soils, the contact angle increased sharply with increasing water content. A similar pattern was found for the New Zealand volcanic ash soils. . However, the contact angle of the New Zealand volcanic ash soils was greater than 1000 at field water content. Directly measured contact angles using the SDM were in good agreement with indirectly obtained contact angles using the MED test. The contact angle sharply decreased with soil-water contact time in volcanic ash soil samples at higher water contents.

キーワード: 撥水性, 火山灰土, sessile drop method, water droplet penetration test, molarity of ethanol droplet test Keywords: soil water repellency, volcanic ash soil, sessile drop method, water droplet penetration test, molarity of ethanol droplet test

(May 20-25 2012 at Makuhari, Chiba, Japan)

©2012. Japan Geoscience Union. All Rights Reserved.



AGE04-P19

会場:コンベンションホール

時間:5月20日17:15-18:30

## 多周波数電磁探査機による農林地の土壌環境管理の評価

Evaluation of management practices in agricultural and forest lands by the multiplefrequency electromagnetic surveying

宮本 珠未 <sup>1</sup>\*, 森 也寸志 <sup>2</sup>, 宗村 広昭 <sup>1</sup>, 井手 淳一郎 <sup>3</sup>, 末継 淳 <sup>2</sup> MIYAMOTO, Tamami<sup>1</sup>\*, MORI, Yasushi<sup>2</sup>, Hiroaki Somura<sup>1</sup>, IDE, Jun'ichiro<sup>3</sup>, SUETSUGU, Atsushi<sup>2</sup>

<sup>1</sup>島根大学 生物資源科学,<sup>2</sup>岡山大学 環境理工学部,<sup>3</sup>Finnish Forest 研究所 フィンランド

<sup>1</sup>Graduate School of Life and Environmental Science, Shimane University., <sup>2</sup>Graduate School of Environmental Science, Okayama University., <sup>3</sup>Finnish Forest Research Institute, Finland

### . はじめに

農林地は流域面積の中で大きな割合を占めることが多く,水環境の汚濁負荷に対して大きな影響を及ぼす.これま での研究では,河川水や暗渠排水を採水・分析することから面源負荷量を評価し,大きな成果を挙げている.さらにこ こで土壌調査を広域で効果的に行えればその効果は非常に大きいが,一般に大変な時間と労力を伴う.そこで本研究で は調査手法の開発を目的に,非破壊かつ迅速に深部まで土壌調査を行う事が出来る多周波数電磁探査機を用いて電気伝 導度(EC)を測定し,農林地の管理が土壌環境に与える影響を調べた.主に島根県隠岐郡隠岐の島を調査対象とし,島の 面積大部分を占める森林についての調査を行った.

#### . 実験の方法

隠岐の島では森林面積の割合が非常に多く、水源涵養という役割の大きい森林の状態とその土壌環境について調査した.2010年8月30-31日に9サイトにおいて土壌環境の調査を行い、管理が土壌環境に与える影響について評価した. 島の中の9サイトについて、電磁探査機(米国 Geophex, GEM-2)を用いて、GPSによる位置情報と合わせて電気伝導度を測定した.周波数は、47970、24510、7950、3870、2310Hzに設定した.さらに、土壌水分計(米国 Stevens 社)を用いて土壌水分、電気伝導度と土壌温度の測定も行った.

. 実験結果と考察

電磁探査の結果を鉛直プロファイルで表示すると,土壌環境の違いは表層近くに特徴的に現れることが分かった.そ こで最表層を表すデータを従来法電気伝導度計と比較すると高い相関が得られ,計測の妥当性が得られた.

調査地には,間伐処理が行われている森林と行われていない森林が存在し,間伐の行われている森林の方が電気伝導 度が低いことがわかった.間伐の行われていない森林は,林内が暗く,下層植生があまり見られなかった.そのため土 壌中に存在する可溶性塩類が植物にあまり利用されず,高い電気伝導度が観測されたと考えられた.また間伐が行われ ていない森林では土壌の透水性が低く,表層に物質が集中する傾向を裏付けた.実際,有機物も浅いところだけに観察 されることが多く,浸透性の悪さが表層への物質の集中を促していると推測された.現在は森林として利用されている サイトでも,過去に農地として利用されていた場所では,電気伝導度が高くなる傾向があり,現在の管理以外にも過去 の利用履歴が土壌環境に影響していることがわかった.一方,電磁探査の結果は全炭素量との相関は低いため,可溶性 塩類を効果的に計測していると判断された.

.まとめ

電磁探査を用いることによって,土地管理や利用履歴を電気伝導度の違いとして面的に評価することできた.短時間 に広範囲の調査が可能であり,詳細調査の前のスクリーニングに役立つと考えられた.

#### キーワード: 電磁探査, 土壌環境管理, 森林

Keywords: Electromagnetic sounding, land management, forest

(May 20-25 2012 at Makuhari, Chiba, Japan)

©2012. Japan Geoscience Union. All Rights Reserved.



AGE04-P20

会場:コンベンションホール

### レーザー回折式粒度分布測定装置を用いた土の粒度試験 Grain size analysis by laser diffraction particle size analyzer.

森澤 太平<sup>1\*</sup>, 森 也寸志<sup>2</sup>, 金子 信博<sup>3</sup> MORISAWA, Taihei<sup>1\*</sup>, Mori Yasushi<sup>2</sup>, Kaneko Nobuhiro<sup>3</sup>

1 島根大学生物資源科学部, 2 岡山大学大学院環境学研究科, 3 横浜国立大学大学院環境情報研究院

<sup>1</sup>Faculty of Life and Environmental Science, Shimane University, <sup>2</sup>Graduate School of Environmental Science Okayama University, <sup>3</sup>Graduate School of Environment and Information Science, Yokohama National University

土の粒度試験は、土壌の性質を評価する方法の1つで、多くの研究成果が得られている.試験方法としてJIS法が広く 用いられているが、多数の土の粒度試験を行う場合、試験に時間がかかり大きな労力を必要とする.本研究では、LDPSA を用いて土の粒度を評価し、土の粒度試験におけるLDPSAの有用性を検討した.その結果、JIS法とLDPSAを用いた 方法では粒径の細かい領域で差があった.またLDPSAを用いると、試料土に含まれるTCが減少すると細かい粒子が増 加することが観察された.これはTCが減少することで土壌の団粒が分解された結果と考えられる.これらのことから、 LDPSAはJIS法の代用に用いることは難しいものの、同一の試料の変化を測定することに有用であると考えられた.

キーワード: レーザ回折式粒度分布測定装置, 土の粒度試験, 土壌有機物 Keywords: Laser Diffraction Particle Size Analyzer, Grain size analysis, Soil organic matter

(May 20-25 2012 at Makuhari, Chiba, Japan)

©2012. Japan Geoscience Union. All Rights Reserved.



AGE04-P21 会場:コンベンショ

会場:コンベンションホール

時間:5月20日17:15-18:30

Input rate of sublacustrine gas into Lake Nyos (Cameroon, West-Africa) inferred from diffuse CO2-flux measurement and hy Input rate of sublacustrine gas into Lake Nyos (Cameroon, West-Africa) inferred from diffuse CO2-flux measurement and hy

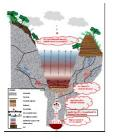
Issa Issa<sup>1\*</sup>, Issa Issa<sup>1</sup>, Yoshida Yutaka<sup>1</sup> ISSA, Issa<sup>1\*</sup>, Issa Issa<sup>1</sup>, Yoshida Yutaka<sup>1</sup>

<sup>1</sup>Tokai Univ. Dept. Chem., Sch. Sc <sup>1</sup>Tokai Univ. Dept. Chem., Sch. Sc

Because of its importance to understand the mechanism and the origin of the mid 1980s fatale exhalation of gas, mainly magmatic carbon dioxide (CO2) from Lake Nyos, on one hand, and on the other hand, for the sake of preventing and management of future gas explosion related hazards in Nyos area, the hydrothermal system of the lake was extensively investigated over the last quarter the century with the objective to quantify CO2 recharge rates and determine the feeding paths. More than 25 years after the catastrophe which killed 1734 people in the North-West Region of Cameroon, we revisit the question which remains of primary importance with regards with the extraordinarily high rate of gas build-up observed soon after the gas disaster. Based on results of diffuse CO2 measurement (CO2-flux) surveys we conducted in January 2009 and information on the hydrological system, input rate from hydrothermal system was estimated at 258.4 (0.7) Mmol/yr. The value estimated above using a mass balance equation CO2inp=CO2acc+CO2flux, (where CO2input CO2acc and CO2flux stand for inputs from hydrothermal system, accumulation rates and diffuse CO2 loss respectively) implies about 42.6 (0.3%) of gas supplied from beneath the lake accumulates to constitute the time bomb. If we compare the gas rate and the ground water input rate at depth below 50 m of 9 l/sec estimated from hydrological observations, the ensuing gas-

rich water would attain a concentration of 0.9 mol/l implying 136% saturation (e.g saturation level of 0.630 mol/l maximum) at system pressure (210 m depth). We believe that the high gas-rich water supply type model which was more or less accepted for past several years is incompatible with observations above because of the plumes gas oversaturated waters may generate. Instead, we advocate for a diffusional type model in which gas is supplied in the form of pure CO2 distributed throughout sediment/water interface where the specific flux would be 23 micromol/sec/m2. The view complements well the absence of horizontal anomalies (gas is evenly distributed) as suggested by several transect profiles of the lake. Else, this study permits distinguish between the recharge rate (=accumulation rate) which relates to time required for the event to repeat itself and the input rate related to activity of sublacustrine system.

 $\neq - \nabla - F$ : CO2-flux, Lake Nyos, gas exhalation, time bomb Keywords: CO2-flux, Lake Nyos, gas exhalation, time bomb



(May 20-25 2012 at Makuhari, Chiba, Japan)

©2012. Japan Geoscience Union. All Rights Reserved.



AGE04-P22

会場:コンベンションホール

# LAT-PIV 手法を用いた間隙流速測定とCTRW モデルのパラメータ推定 Measurement of pore velocity by using LAT-PIV, and parameter estimation of CTRW

新屋 樹<sup>1\*</sup>, 田嶋 脩平<sup>1</sup>, 羽田野 祐子<sup>1</sup> ARAYA, Itsuki<sup>1\*</sup>, TAJIMA, Shuhei<sup>1</sup>, HATANO, Yuko<sup>1</sup>

#### <sup>1</sup> 筑波大学大学院システム情報 工学研究科

<sup>1</sup>Graduate School of Systems and Information Engin eering, University of Tsukuba

In recent years, the problem of soil pollution has been concerned in Japan. Soil pollution has some problems. For example, while soil pollution is close to us, but we could hardly to feel the pollution itself. Furthermore, the remediation of ground requires enormous costs and long time. This is the reason why we have to predict and take measures in early stages.

Recently CTRW (: Continuous Time Random Walk) model has been widely attempted to predict the behavior of substances in the groundwater. This model can describe the anomalous diffusion that it is difficult for ADE (Advection-Dispersion Equation) to describe. However, in the CTRW model, it is one of the most difficult problems that the model parameters cannot be fixed a priori.

In this study, we proposed a method to estimate the parameter A of CTRW by using the LAT-PIV (Laser Aided Tomography-Particle image velocimetry) method. LAT-PIV is a method that can visualize the internal structure of porous medium, and the behavior of tracers in fluid. We packed the glass beads of 2mm-5mm and 5mm-10mm in the clear plastic box (10 cm in length, 10 cm in width, 40 cm in height), and then filled the acryl box with silicone oil and tracer particles. Silicone oil is poured with the pomp at constant flow velocity, and razor sheet is irradiated to the plastic box from the side. We can hereby observe the internal behavior of porous medium. We conducted experiments and obtained the histogram of the pore velocity in the porous medium. After that, we calculated the value of A from the shape of histogram.

In this computer program which outputs pore velocity, the pore velocity is calculated by comparing two continuous visualized images. In this process, every image is divided into 1536 parts (48 by 32 parts) and the pore velocity is calculated at each grid. At this time, each grid searches the grid where tracers moved.

However, we found two problems in this process. When searching the exact grid where tracers moved, some unexpected pore velocities are calculated because the glass beads are distributed in various places. To avoid calculating these abnormal velocities, we improved this computer program. The glass points are shown by black pixels in images. We replaced these black points with red pixels that shows pore fluid. Because of this improvement, we succeed in reducing some unexpected pore velocities.

Another problem is that the zero velocity is calculated at the almost black grid (showing almost glass beads), which does not actually show the behavior of tracer particles. To make this computer program not to calculate such zero velocity, we set a certain threshold value. Because of this improvement, each grid became be able to decrease the zero velocity one tenth in comparison with the original.

As a result of analyzing the images by using improved algorism, we obtained some pore velocity distributions. From the pore velocity distribution, we estimated the value of A. When we used the glass beads of 5mm-10mm, the value of A was 0.635, and when we used the glass beads of 2mm-5mm, the values of A were 0.979 and 0.916. From this result, we found that the size of glass beads influences the value of A, on the contrary, the flow rate is not related to the value of A.

### キーワード:土壌汚染,異常輸送,連続時間ランダムウォーク,不均質,粒子画像流速測定法,多孔質媒体

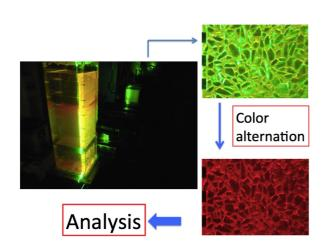
Keywords: soil pollution, anomalous transport, continuous time random walk, heterogeneity, PIV, porous medium

# Japan Geoscience Union Meeting 2012 (May 20-25 2012 at Makuhari, Chiba, Japan)

(May 20-25 2012 at Makuhari, Chiba, Japan) ©2012. Japan Geoscience Union. All Rights Reserved. Japan Geoscience Union

AGE04-P22 会場:コンベンションホール

時間:5月20日17:15-18:30



(May 20-25 2012 at Makuhari, Chiba, Japan)

©2012. Japan Geoscience Union. All Rights Reserved.



AGE04-P23

会場:コンベンションホール

### Study of the aboveground hydrological processes in an unmanaged coniferous forest Study of the aboveground hydrological processes in an unmanaged coniferous forest

Xinchao SUN<sup>1\*</sup>, Yuichi Onda<sup>1</sup>, Kyoichi Otsuki<sup>2</sup>, Takami Saito<sup>2</sup> SUN, Xinchao<sup>1\*</sup>, ONDA, Yuichi<sup>1</sup>, Kyoichi Otsuki<sup>2</sup>, Takami Saito<sup>2</sup>

<sup>1</sup>Falculty of Life and Environmental Sciences, University of Tsukuba, <sup>2</sup>Kasuya Research Forest, Kyushu University <sup>1</sup>Falculty of Life and Environmental Sciences, University of Tsukuba, <sup>2</sup>Kasuya Research Forest, Kyushu University

Through field observations we monitored the hydrological processes by measuring gross precipitation (P), throughfall (TF), stemflow (SF), transpiration (Et) and evaporation (Ef) in the Japanese cypress plantation forest floor throughout the 2011 wet season (June-October) in Karasawa Mt., Tochigi Prefecture, Japan. Previous studies have shown the different hydrological components separately. However the interaction of each and every component as a system has not been investigated in one unit. Therefore, in this study, individual components of the hydrological processes were quantified and below ground water storage was estimated by water mass balance equation. Field measurements and hydrograph analysis showed that of the 882.2 mm of cumulative gross precipitation generated by 30 rainfall events during the study period, throughfall, stemflow, and interception loss accounted about 70.6% (622.8 mm), 11.4% (100.7 mm), and 18.0% (158.7 mm), respectively. 82.0% (723.5 mm) of cumulative gross precipitation reached the forest floor, while 16.2% (152.3 mm) was lost through transpiration and 13.1% (123.1 mm) was evaporated from forest floor. According to water mass balance equation, below ground water storage was about 50.7% (447.5 mm), which composed of almost half of cumulative gross precipitation, in other words, 49.3% (434.7 mm) of gross precipitation were consumed in the unmanaged Japanese cypress forest. Daily stand transpiration varied from 0.09 to 2.53 mm day-1 with a mean value of 1.48 mm day-1, and daily evaporation loss from forest floor spread from a minimum value of 0.26 mm day-1 to a maximum value of 3.7 mm day-1 with a mean value of 1.2 mm day-1. Thus, in the unmanaged and dense Japanese cypress plantation forest, the following water loss order can be identified: canopy interception > transpiration > forest floor evaporation. This implies that through forest management and correcting the canopy density, it is possible to improve the ground water capital and water storage capacity of the entire forest watershed.

 $\neq - \nabla - F$ : Precipitation, Throughfall, Stemflow, Transpiration, Evaporation, Japanese cypress Keywords: Precipitation, Throughfall, Stemflow, Transpiration, Evaporation, Japanese cypress

(May 20-25 2012 at Makuhari, Chiba, Japan)

©2012. Japan Geoscience Union. All Rights Reserved.



AGE04-P24

会場:コンベンションホール

## 素過程に基づく化学風化モデリング:簡略化の検討 Process-based modeling of chemical weathering: A step to reduce model complexity

野津 太一<sup>1\*</sup>, 田近 英一<sup>2</sup> NOZU, Taichi<sup>1\*</sup>, TAJIKA, Eiichi<sup>2</sup>

### <sup>1</sup> 東大院・理・地惑,<sup>2</sup> 東大院・新領域・複雑理工

<sup>1</sup>Dept. EPS, Sch. Sci, Univ. Tokyo, <sup>2</sup>Dept. Complex. Sci. Eng., Univ. Tokyo

Riverine export of major and minor elements to the oceans plays an important role in global biogeochemical cycles. Understanding the response of riverine export to environmental changes over various time- and spatial-scales is therefore essential for prediction of future changes in riverine chemistry including nutrients and pollutants.

Although quantification of chemical weathering rates has been recognized as one of the most important challenges to understanding the Earth system, there remain two scientific and technical problems to be resolved: a significant discrepancy between field- and laboratory-scale weathering rates and computational load for integration of process-based weathering models to large scale climate models such as general circulation models.

A new process-based chemical weathering model was developed to examine possibilities of a reduction of the computational load without losing its ability to reproduce riverine major ion concentrations. We applied the model with full complexity (i.e. vertically one-dimensional heat, moisture, gas, and solute transport and dissolution/precipitation of all minerals) to three different small watersheds to verify the model to reproduce major ion concentrations of modern streams. Then, we reduced model complexity by removing its vertical dimension and/or reducing the number of minerals to be considered. We will present sensitivity of the model results to the reductions of model complexity, and discuss how such process-based weathering models can be applied to environmental studies.

#### キーワード:化学風化,数値モデル,渓流水組成

Keywords: chemical weathering, process-based modeling, stream chemistry

(May 20-25 2012 at Makuhari, Chiba, Japan)

©2012. Japan Geoscience Union. All Rights Reserved.



AGE04-P25

会場:コンベンションホール

時間:5月20日17:15-18:30

### 蒸発法とマルチステップ流出法による土壌の水分移動特性の推定 Estimating soil hydraulic properties obtained from evaporation and multi-step outflow experiments

朝田 景<sup>1\*</sup>, 斎藤 広隆<sup>2</sup>, 吉川 省子<sup>1</sup>, 江口 定夫<sup>1</sup> ASADA, Kei<sup>1\*</sup>, SAITO, Hirotaka<sup>2</sup>, YOSHIKAWA, Seiko<sup>1</sup>, Sadao Eguchi<sup>1</sup>

### 1 農業環境技術研究所, 2 東京農工大学大学院農学研究院

<sup>1</sup>National Institute for Agro-Environmental Sciences, <sup>2</sup>Department of Ecoregion Science, Tokyo University of Agriculture and Technology

Inverse modeling using data from transient experimental methods such as multistep outflow (MSO) method and evaporation (EVP) method are frequently used for estimating unsaturated soil hydraulic parameters. However, comparisons between different inverse results obtained from MSO and EVP methods are scarce in the literature, especially for organic-rich soils with low bulk density, e.g. Andosol. The objective of this study was to determine and compare unsaturated hydraulic properties of Andosol from data collected using both methods. Undisturbed soil core samples (5.0 cm in i.d. and 5.1 cm in height) were taken from soil at a depth of 0-5 cm. The packed soil samples were also used for the experiments. After the MSO method, the same soil core samples were saturated again for the EVP method. The MSO method yielded a set of pressure heads ( $h_{MSO}$ ) or cumulative water outflow ( $Q_{MSO}$ ) vs. time while the EVP method obtained a set of pressure heads ( $h_{EVP}$ ) or cumulative water flux ( $V_{EVP}$ ) vs. time. A one-dimensional model based on Richards' equation, HYDRUS-1D (ver.4.14), was then used to analyze data to estimate soil unsaturated hydraulic parameters. The unknown parameters were accomplished by minimizing the objective functions which described the differences between observed and estimated  $h_{MSO}$ ,  $h_{EVP}$ ,  $Q_{MSO}$  and  $V_{EVP}$ , respectively. The results could be important in determining the agreement of soil hydraulic parameters obtained from both experiments and provide more precise and accurate characterization of water and solute transport.

(May 20-25 2012 at Makuhari, Chiba, Japan)

©2012. Japan Geoscience Union. All Rights Reserved.



AGE04-P26

会場:コンベンションホール

## 乾燥地不飽和帯地盤構造調査への地中レーダの適用性 Applicability of Ground Penetrating Radar for investigation of vadose zone in arid land

黑田 清一郎<sup>1\*</sup>, 井上 光弘<sup>2</sup>, 河合 隆行<sup>2</sup>, 斎藤 広隆<sup>3</sup>, 吉田 勇介<sup>3</sup>, 渡邊 雅之<sup>4</sup>, 竹下 裕二<sup>5</sup>, 岡 智宏<sup>5</sup> SEIICHIRO, Kuroda<sup>1\*</sup>, Mitsuihiro Inoure<sup>2</sup>, Takayuki Kawai<sup>2</sup>, SAITO, Hirotaka<sup>3</sup>, Yusuke Yoshida<sup>3</sup>, Masayuki Watanabe<sup>4</sup>, Yuji Takeshita<sup>5</sup>, Tomohiro Oka<sup>5</sup>

1 農研機構 農村工学研究所, 2 鳥取大学, 3 東京農工大学, 4 静岡県, 5 岡山大学

<sup>1</sup>National Institute for Rural Engineering, <sup>2</sup>Tottori University, <sup>3</sup>Tokyo University of Agriculture and Technology, <sup>4</sup>Shizuoka Prefecture, <sup>5</sup>Okayama University

We evaluate the applicability of Ground Penetrating Radar(GPR) for characterization of subsurface structure and groundwater in arid land, which control the transport phenomena of water and solute transport in vadose zone.

We conducted the field test in the fields of Arid Land Research Center, Tottori university, using the GPR system with shielded antennas of dominant frequencies, 100,200,400,500,900,1.5GHz. Soil type in the field is almost uniform sand, and water content of soil is around or lower then 5%. Then soil is considered to be lossless media in electric magnetic sense. Penetration depth of each antenna is deeper than values usually reported . For example penetration depth of the system with 100MHz antennas is considered to be in the range from 20 to 30m.

We visualize 3D subsurface structure using the 100 MHz antenna. The obtained image shows the distribution of ground water table and layer which seems volcanic ash seam in sand and will control water recharge process in vadose zone.

キーワード: 地中レーダ, 不飽和帯, 地盤構造, 乾燥地 Keywords: Ground Penetrating Radar (GPR), Vadose zone, Subsurface structure, Arid land

(May 20-25 2012 at Makuhari, Chiba, Japan)

©2012. Japan Geoscience Union. All Rights Reserved.



AGE04-P27

会場:コンベンションホール

## 農地土壌中 CO<sub>2</sub> 動態予測に関する研究 Predicting Soil CO<sub>2</sub> dynamics in the vadose zone of Andisol in Western suburb of Tokyo

加藤千尋<sup>1\*</sup>,西村拓<sup>1</sup>,井本博美<sup>1</sup>,宮崎毅<sup>1</sup>

KATO, Chihiro<sup>1\*</sup>, NISHIMURA Taku<sup>1</sup>, IMOTO Hiromi<sup>1</sup>, MIYAZAKI Tsuyoshi<sup>1</sup>

1 東京大学大学院農学生命科学研究科

<sup>1</sup>University of Tokyo

Soil retains two to three times more carbon (C) than the atmosphere dose<sup>1</sup>). To simulate the soil  $CO_2$  dynamics, the effects of soil respiration on C storage, which is sensitive to soil temperature and moisture, must be evaluated quantitatively. Model investigations of soil  $CO_2$  dynamics have been conducted mainly for forest soils. Recently, C capture and storage by soil has been recognized as a function of agricultural field, and capacity of C storage in arable land has been discussed. For example, compost application to agricultural field has been attempted to increase C storage in soil. The objective of this study is to predict soil  $CO_2$  dynamics in the arable land using HYDRUS<sup>2</sup>).

For model validation, continuous monitoring has conducted at Institute for Sustainable Agro-ecosystem Services of the University of Tokyo (ISAS) in western suburb of Tokyo. The soil of 0 to 35 cm under the surface was Kuroboku andisol, and below it to 100cm, Tachikawa loam andisol was distributed. A 10 m square bare area was prepared for study site. Soil moisture and temperature at eight depths and soil  $CO_2$  concentration at three depths were measured every 20 minutes from Jul. 2010 to Sept. 2011.  $CO_2$  efflux from the surface was measured with closed chamber method in both summer and winter. Meteorological data was obtained from ISAS and AMeDAS station located in Fuchu city, near the field.

In the simulation, considering the vertical distribution of dry bulk density and soil texture, simulation area was divided in three layers i.e. cultivated, hardpan and Tachikawa loam layer, respectively. Durner-Mualem model<sup>3</sup>) was employed for soil hydraulic function and parameters were determined by inverse analysis with evaporation method<sup>4</sup>). Volumetric water content at saturation  $Q_s$  is an important parameter to predict diffusion of CO<sub>2</sub> through air filled pores in a variably saturated soil. In this study, porosity of the field soil was employed asQs. Chung and Horton<sup>4</sup>) model was used for soil thermal conductivity. Parameters for CO<sub>2</sub> production were referred to Buchner et al.<sup>5</sup>).

Simulation of soil  $CO_2$  dynamics, including  $CO_2$  production and transport, was conducted using HYDRUS-1D from 1st Jan. 2010 to 30th Sept., 2011. In the model, since  $CO_2$  production rate is affected by soil moisture and temperature, HYDRUS first simulates the soil water and heat transport and then production and transport of  $CO_2$  are predicted.

Initial conditions (I.C.s) were determined with preliminary calculation from 1st Jan. to 31st Dec., 2010. Boundary conditions (B.C.s) for water movement were hourly observed rainfall and daily evaporation rate which had been calculated with meteorological sub model of HYDRUS. Separately calculated soil surface temperature using meteorological data and energy balance equations were given for thermal B.C.. Atmospheric CO<sub>2</sub> concentration was applied for B.C. of CO<sub>2</sub>. The final results of the preliminary calculation were employed as I.C.s for exact numerical simulation. Then simulated values were compared with monitored data for model validation.

The model could describe well the daily and seasonal variation of soil moisture, temperature and  $CO_2$  concentration. Predicted  $CO_2$  concentration at the hardpan layer was higher than other layers because of the small diffusivity of dense hardpan layer. This phenomenon had been observed in other field where hardpan layer existed<sup>6</sup>). Predicted cumulative  $CO_2$  flux for a year was also comparable to the value which was estimated with observed data. HYDRUS could simulate the soil  $CO_2$  dynamics in arable land well.

References 1)Sundquist, 1993, Science, 934-941; 2)Simunek et al., 2008, Vadose Zone J. 7:587-600 3)Durner, 1994, Water Resour. Res, 30:211-223 4)Chung & Horton, 1987, Water Resour. Res. 23:2175-2186 5) Buchner et al., 2008, J. of Hydrol., 361, 131-14 6)Fujikawa et al., 2000, Trans. JSIDRE, 225, 111-118

キーワード: 土壌中 CO<sub>2</sub> 動態, フィールドモニタリング, 数値計算 Keywords: Soil CO<sub>2</sub> dynamics, Field monitoring, Numerical simulation

(May 20-25 2012 at Makuhari, Chiba, Japan)

©2012. Japan Geoscience Union. All Rights Reserved.



AGE04-P28

会場:コンベンションホール

時間:5月20日17:15-18:30

## Ecosystem Modeling for a Temperate Grassland Wind-Erosion Scheme Ecosystem Modeling for a Temperate Grassland Wind-Erosion Scheme

Nandintsetseg Banzragch<sup>1\*</sup>, Masato Shinoda<sup>1</sup> BANZRAGCH, Nandintsetseg<sup>1\*</sup>, Masato Shinoda<sup>1</sup>

<sup>1</sup>Arid Land Research Center, Tottori University, Japan

<sup>1</sup>Arid Land Research Center, Tottori University, Japan

Temperate grasslands are significant or potentially significant source for dust emission; however, detailed relationships among dust emission and characteristics of grasslands, in particular the special roles of vegetation and grazing are not well documented. Moreover, existing dust models do not have sufficient capability in modeling vegetation growth and decay, which play a major role in temperate grassland aeolian processes. In this study, we assessed the grassland ecosystem model (DAYCENT) for its capability to provide estimations of vegetation dynamics under different grazing conditions in order to incorporate into a temperate grassland wind-erosion scheme. DAYCENT model was parameterized with the field experiment data (soil physical/chemical properties, vegetation and grazing) at the Bayan Unjuul (BU) site in 2010-2011. BU is located in north of the most frequent dust outbreak region in Mongolia. The results from the model have been validated 8-years (2003-2010) plant phytomass (Live, dead, and litter) and species, and soil data obtained at the grazed and un-grazed areas at the BU. Generally, the model performed reasonably well in simulating seasonal and interannual variations in the observed plant production. However, some discrepancies may be due to the fact that the model does not consider year-to-year changes in plant species composition. It is important to note that the model could simulate realistically the effect of grazing on grasslands and vegetation memory, which suppressed dust outbreaks. Therefore, this model will provide a useful tool for dust emission study in temperate grasslands.

 $\neq - \nabla - \beta$ : Temperate grasslands, Ecosystem modeling, Integrated Wind-Erosion Scheme, Dust emission, Vegetation Keywords: Temperate grasslands, Ecosystem modeling, Integrated Wind-Erosion Scheme, Dust emission, Vegetation