(May 20-25 2012 at Makuhari, Chiba, Japan)

©2012. Japan Geoscience Union. All Rights Reserved.

AHW30-01

Room:101A



Time:May 22 09:00-09:15

### Water and solute dynamics in soils under different environments

KOBAYASHI, Masahiro<sup>1\*</sup>, S. Yoshinaga<sup>2</sup>, Y. Itoh<sup>1</sup>

<sup>1</sup>Forestry and Forest Products Research Instutute, <sup>2</sup>Kyushu Reserach Center, Forestry and Forest Products Research Instutute

The water and solute flux in soils was measured at lower slops and upper slopes in the Katsura experimental forest (KEF) and the Tsukuba experimental forest (TEF), both located in Ibaraki, Japan. The soil water flux was around 300 mm less than throughfall at the upper slopes and exceeded the throughfall at the lower slopes and the same level at the lower slopes. The percentage of the flux of nitrate-N to inorganic-N below litter layer was about 70 at the upper slope and larger than 90 at the lower slopes, reflecting high nitrification rate in moist conditions. The nitrogen deposition by throughfall was less than 10 kg ha<sup>-1</sup> y<sup>-1</sup> in KEF and was near 20 kg ha<sup>-1</sup> y<sup>-1</sup> in TEF. The nitrate-N flux at 100 cm depth was almost zero at KEF and exceeded 40 kg ha<sup>-1</sup> y<sup>-1</sup> at TEF. In TEF, the nitrogen input is thought to exceed the ecological demand. High nitrate concentration in TEF soil caused leaching of Ca and mobilization of Al.

Keywords: Forest soil, water, solute, site environment

(May 20-25 2012 at Makuhari, Chiba, Japan)

©2012. Japan Geoscience Union. All Rights Reserved.

AHW30-02

Room:101A



Time:May 22 09:15-09:30

# Comparison of evapotarnspiration obtained through multiple observation methods from a planted forest on complex terrain

SHIMIZU, Takanori<sup>1\*</sup>, Tomo'omi Kumagai<sup>2</sup>, Masahiro Komayashi<sup>1</sup>, Shin'ichi Iida<sup>1</sup>, Reo Ikawa<sup>4</sup>, Koji Tamai<sup>1</sup>, Akira Shimizu<sup>3</sup>

<sup>1</sup>Forestry and Forest Products Research Institute, <sup>2</sup>Hydrospheric Atmospheric Research Center, Nagoya University, <sup>3</sup>Kyushu Research Center, Forestry and Forest Products Research Institute, <sup>4</sup>National Institute of Advanced Industrial Science and Technology

#### Introduction

Temperate evergreen conifers in eastern Asia are largely distributed in the warm-temperate region and subtropical region, and they grow in rather humid environment under the effect of monsoon, and it is significant to quantify the evapotranspiration (ET) and its characteristics of seasonal variation in such area from the point of view of global and local water cycle. Among the warm-temperate region, southeastern part of Japan is characterized by the highest precipitation rate. Further, planted conifers are the most dominant species in Japan, and about 18% of the land surface of the country is covered with conifers planted in 1950's. Since the trees were planted patchy and have grown usually on a mountainous terrain, it is difficult to estimate ET factor from a single method of observation. Thus, in this study we apply multiple observation methods for a planted coniferous forest in southeastern part of Japan, and try to examine ET estimated from each method.

#### **Materials and Method**

Measurement was carried out at Kahoku experimental watershed (KHEW: 33° 08'13.3" N, 130° 42'34.3"E) in Kyushu Island, southwestern part of Japan. The main vegetation is Japanese cider (sugi), planted around the valley to lower hillside, and Japanese cypress (hinoki) planted at upper hillside to the ridge. Runoff was measured at 2 small watersheds (Shimizu et al., 2003; Shimizu, 2007), and net rainfall was measured at an outer open space near the watersheds. Rainfall interception was obtained from 3 plots observation (middle-sugi plot, large-sugi plot and hinoki plot), from the measurements of stem flow and rainfall on the forest floor. Sap flux observation was carried out by applying Granier type sensors at sugi forest stands, to compare the effect of slope position on the plot scale evaporation (Kumagai et al., 2007). The latent heat flux was measured through closed-path method, with a sonic anemo-thermometer and a sampling intake to an IRGA installed at the top of the 50-m meteorological tower, which was built on the middle of the smaller watershed. The data used mainly for the analysis was obtained between 2007 and 2008.

#### Results

In the year 2007, the annual net rainfall was 1956.5mm, and rainfall interception measured at middle-sugi plot was estimated as 435.3mm. The annual runoff values between the 2 watersheds are remarkably different, and it would be caused the difference of the bedrock inclination direction from the surface landform (Ikawa, 2008). The area-based evaporation values from overstory sugi trees were differed by slope position, but it might be compensated by evaporation from understory which grew more thickly at the upper slope position. The trend of latent heat flux divided by two wind direction was significantly different from each other, which might be related with steep slope and relatively small hinoki trees in the south direction from the tower. In the presentation, we will apply these results to discussion about the annual water budget.

#### References

Ikawa, R. (2008) Doctoral Theses of Kumamoto Univ., pp.60. Kumagai, T. et al. (2007) Tree physiology, 27, 161-168. Shimizu, A. et al. (2003) Hydrological Processes, 17, 3125-3139. Shimizu, T. (2007) Boundary-layer Meteorology, 122, 417-438.

Keywords: Planted Coniferous forest, Complex terrain, Evapotranspiation, Rainfall-runoff, Latent heat flux, Sap flux measurement

(May 20-25 2012 at Makuhari, Chiba, Japan)

©2012. Japan Geoscience Union. All Rights Reserved.

AHW30-03



Time:May 22 09:30-09:45

# Community structures and activity of denitrifying microbes in forested catchment: survey using nitrite reductase genes

Maya Aoki<sup>1</sup>, OHTE, Nobuhito<sup>1\*</sup>, Chie Katsuyama<sup>2</sup>, Yuichi Suwa<sup>2</sup>, Takeshi Tange<sup>1</sup>

<sup>1</sup>Graduate School of Agr. and Life Sci. University of Tokyo, <sup>2</sup>Faculty of Science and Engineering

To elucidate the mechanisms of denitrification processes in the forested catchment, microbial ecological approaches have been applied in an experimental watershed that has previously investigated its hydrological processes. The study catchment is located in the Chiba prefecture in central Japan under the temperate Asian monsoon climate. Potential activities of denitrification of soil samples were measured by incubation experiments under anoxic condition associated with Na<sup>15</sup>NO<sub>3</sub> addition. Existence and variety of microbes having nitrite reductase genes were investigated by PCR amplification, cloning and sequencings of nirK and nirS fragments after DNA extraction. Contrary to our early expectation that the potential denitrification potential was higher at deeper soil horizons than deeper soils. This suggested that the deficiency of NO<sub>3</sub><sup>-</sup> as a respiratory substrate for denitrifier occurred in deeper soils especially in the summer. However, high denitrification activity and presence of microbes having nirK and nirS in surface soils usually under aerobic condition was explainable by the fact that the majority of denitrifying bacteria have been recognized as a facultative anaerobic bacterium. This also suggests the possibility of that denitrification occurs even in the surface soils if the wet condition is provided by rainwater during and after a storm event. Community structures of microbes having nirK are sensitive to the concentration of soil organic matters and ones with nirS is sensitive to soil moisture contents.

Keywords: forest soil, denitrification, microbial comunity, functional gene

(May 20-25 2012 at Makuhari, Chiba, Japan)

©2012. Japan Geoscience Union. All Rights Reserved.



AHW30-04

Room:101A

### Denitrification rates in different shallow aquifers

EGUCHI, Sadao<sup>1\*</sup>

<sup>1</sup>National institute for Agro-Environmental Sciences

Denitrification rate in the shallow aquifer strongly depends on the hydrogeological setting and land-use conditions. The objectives of this presentation are to review and compare denitrification rate obtained under different hydrogeological setting and land-use conditions and to examine simple model of denitrification rate in different shallow aquifers.

Keywords: denitrification, shallow aquifer

(May 20-25 2012 at Makuhari, Chiba, Japan)

©2012. Japan Geoscience Union. All Rights Reserved.

AHW30-05

Room:101A



Time:May 22 10:45-11:00

#### Groundwater discharge mechanism and hydro- geological structure in Tottori sand dune

KAWAI, Takayuki<sup>1\*</sup>, SAITO Tadaomi<sup>2</sup>, KANEHISA Kenya<sup>2</sup>, KASUYA Satoshi<sup>2</sup>, SHIOZAKI Ichiro<sup>3</sup>, TADA Yasuyuki<sup>4</sup>

<sup>1</sup>Regional Industrial Academic Cooperation , Tottori University, <sup>2</sup>Faculty of Agriculture, Tottori University, <sup>3</sup>Graduate School of Engineering , Tottori University, <sup>4</sup>Forestry and Forest Products Research Institute

Tottori sand dune is located in Sanin Kaigan national park, Japan. This dune is a valuable worldwide natural landscape and is registered in the global geoparks network. There is a small water area, called an oasis, in this sand dune. The oasis is grows after the rainfall, and an important factor of a natural landscape in the dune. There is a groundwater discharge point that is not dry up throughout the year near the oasis. It has been thought that this groundwater discharge point greatly contributed to the generation of the oasis. But another groundwater discharge points are discovered in the dune. Then, the generation mechanism of the oasis is clarified by spatial water quality and hydro- geological structure.

The groundwater flow in the observation region was classified into two of the east and west. It is suggested that three groundwater discharge points located in the east region contributes to the growth of the oasis. It has been understood that there is a relation up to the oasis and B-1 discharge point from oxygen isotope ratio. A-1 discharge point doesn't have a strong relation in the generation of the oasis. From the resistivity tomography model, the low resistivity material below 200 ohm deposit horizontally at several meters depth from surface. The detected low resistivity material is thought to be a volcanic ash layer, for example, Daisen Kurayoshi pumice fall deposit. This volcanic ashes deposited as to be deep as the eastern, shallow as the western. This result explained the phenomenon that the eastern groundwater contributes to the generation of the oasis.

Keywords: Groundwater discharge, Tottori sand dune, Oxygen Isotope Ratio, Resistivity tomography

(May 20-25 2012 at Makuhari, Chiba, Japan)

©2012. Japan Geoscience Union. All Rights Reserved.

AHW30-06

Room:101A



Time:May 22 11:00-11:15

### Water and Nutrients Dynamics in and around Eucalyptus Forests

TASE, Norio<sup>1\*</sup>, ONODERA, Shin-ichi<sup>2</sup>, YAMANAKA, Tsutomu<sup>1</sup>, TAMURA, Kenji<sup>1</sup>, TAKIZAWA, Sachika<sup>1</sup>, NIHEI, Takaaki<sup>3</sup>, HAYASHI, Hisayoshi<sup>1</sup>, HIRATA, Richardo<sup>4</sup>, SARAIBA, Fernando<sup>4</sup>, TERADA, Rafaeru<sup>4</sup>, SHIROTA, Ricardo<sup>4</sup>

<sup>1</sup>University of Tsukuba, <sup>2</sup>Hiroshima University, <sup>3</sup>Hokkaido University, <sup>4</sup>University of Sao Paulo

Brazil is the biggest eucalyptus forestation country in the world, and 0.6% of a country or 3,500,000 ha is eucalypt forest already. Though there have been several studies reporting environmental impacts of eucalyptus plantation such as over-uptake of water and nutrition, biodiversity loss, volatilized or emitted harmful substances, in Brazil salient issues have not occurred. At first, this project evaluates scientific backgrounds and finds threshold conditions to environmental mal-impacts. Based on verifying environmental functions of eucalyptus such as uptake of over excessed or contaminated nitrate from groundwater and soil erosion control, sustainable crop producing systems with coupling with eucalyptus plantation in land-use sequences could be proposed. Two study sites, Rio Claro and Mandacaru, were set around the area of Piracicaba, Sao Paulo State of Brazil, where sugar cane field and eucalyptus forest are set out sequentially. Piracicaba area is covered by silty sand layers on the undulating peneplain. The annual mean temperature is 21.4 degree C, and average annual precipitation is 1279mm. The stands of the eucalyptus are about 4 years old and their heights are around 15m. Sets of monitoring wells of 3 to 8 m-depth were installed, and groundwater chemistry is analyzed and water levels are surveyed regularly. As preliminary results, groundwater in the sugar cane fields are affected a little by fertilization, that is relatively high nitrate concentration, and surface soil or organic matters are degraded, while those in the eucalyptus forest are fairly good. More research in the next two years could propose possible sustainable farm systems including eucalyptus plantation.

Keywords: eucalyptus, land-use sequences, environmental conservation, groundwater contamination, Sao Paulo, Brazil

(May 20-25 2012 at Makuhari, Chiba, Japan)

©2012. Japan Geoscience Union. All Rights Reserved.

AHW30-07

Room:101A



Time:May 22 11:15-11:30

#### Relationship between Geogenic Solute Concentration and Residence Time in Groundwaters

NAKAYA, Shinji<sup>1\*</sup>, Hideto Aoki<sup>1</sup>, Phan Hoang Minh Ha<sup>1</sup>, Yoshiki Iwai<sup>1</sup>, Akihiro Itoh<sup>1</sup>, NAKANO, Takanori<sup>2</sup>, MASUDA, Harue<sup>3</sup>, MAEDA, Shunsuke<sup>3</sup>, OKABAYASHI, Katsuki<sup>3</sup>, Ashraf A. Seddique<sup>4</sup>, MORIKAWA, Noritoshi<sup>5</sup>, YASUMOTO, Jun<sup>6</sup>, Takuji Nakano<sup>6</sup>

<sup>1</sup>Shinshu University, <sup>2</sup>Research Institute for Humanity and Nature, <sup>3</sup>Osaka City University, <sup>4</sup>Jessore Science & Technology University, <sup>5</sup>Geological Survey of Japan, AIST, <sup>6</sup>University of the Ryukyus

Mineral dissolution rate into groundwater may imply rock weathering and, release and accumulation of geogenic pollutants. In this study, we investigate the relationships between solute concentration and residence time (tR) of spring and well waters in volcanic region, Mt. Yatsugatake, in limestone region, southern Okinawa, and in Holocene aquifer, Bangladesh.

In volcanic region, Mt. Yatsugatake, the residence time of groundwaters ranges from 15 to 50 years. The real velocity is estimated to be from 100 to 500 m/y. The relationship between SiO2 and tR is linear in each watershed, and the slopes of the straight line range from 0.45 to 2.8 mg/L/y. It is inferred that the weathering continues at a constant rate for recent fifty years in each watershed in Mt. Yatsugadake. In limestone region, southern Okinawa, the tR of groundwaters ranges from 15 to 35 years. The relationship between Ca dissolved from the limestone and tR is also linear with the wide slope ranging from 4.3 to 8.0 mg/L/y. The dispersive value of the Ca dissolution rate into groundwater may reflect the effect of a wide range of flow velocities due to heterogeneous hydrogeological structure of limestone. In groundwater As-hotspot zone of Holocene aquifer, Bangladesh, the relationship between total As released into groundwater and tR is also linear for groundwaters recharged from 1970 to 1980, which the slope of the straight line ranges from 26 to 37 micro-g/L/y. Stute et al. (2007) reported that the slope ranges from 19 to 23 micro-g/L/y for groundwater in Holocene aquifer of their study area in Bangladesh, indicating that As release rate into groundwater in As-hotspot zone may be higher than other zones. For groundwaters recharged after 1980, As tends to increase with decrease of tR. For three groundwaters recharged after 1990, the As-release rate are estimated to be 56, 91 and 120 micro-g/L/y calculated simply by dividing As concentration by residence time, suggesting that the As-release into groundwater increases in rate after 1990. This might be related to the increase in groundwater flow velocity due to irrigation pumping started about thirty years ago.

Keywords: groundwater, residence time, Mt. Yatsugatake, Ryukyu limestone, Bangladesh, Arsenic

(May 20-25 2012 at Makuhari, Chiba, Japan)

©2012. Japan Geoscience Union. All Rights Reserved.

AHW30-08



Time:May 22 11:30-11:45

# Characteristics and fluctuation factors of groundwater quality on Ryukyu limestone region in southern part of Okinawa

YASUMOTO, Jun<sup>1\*</sup>, NAKANO, Takuji<sup>1</sup>, NAKAYA, Shinji<sup>2</sup>

<sup>1</sup>University of the Ryukyus, Faculty of Agriculture, <sup>2</sup>Shinshu University, Department of civil engineering

Characteristics and fluctuation factors of groundwater quality(the four major cations (Na+, K+, Mg2+, Ca2+) and four major anions (Cl-, HCO3-, SO42-, NO3-) is investigated using observed data on groundwater at springs and observation wells in the southern part of Okinawa Main Island, Japan, where Ryukyu limestone is extensively distributed. In this study, FS6 survey was conducted to examine the residence time of groundwater in limestone aquifer. The distribution of Ca2+and HCO3-were similar trend because the CO2 charged water first encounters a calcite layer below the groundwater table. It was found that the residence time obtained from FS6 were related with the concentrations of Ca2+ and HCO3. The composition of groundwater was dominated by Na+ and Cl- reflecting salt water in coastal area. It was considered that NO3-N and SO42- centrations were influenced by the rainfall, geological structure and agricultural land use.

Keywords: Groundwater, Water quality, Ryukyu limestone, Characteristics and fluctuation

(May 20-25 2012 at Makuhari, Chiba, Japan)

©2012. Japan Geoscience Union. All Rights Reserved.

AHW30-09

Room:101A



Time:May 22 11:45-12:00

# Aquifer structure and groundwater flow related to arsenic contaminated groundwater in Sonargaon, Bangladesh

MASUDA, Harue<sup>1\*</sup>, Shunsuke Maeda<sup>1</sup>, Katsuki Okabayashi<sup>1</sup>, Muneki Mitamura<sup>1</sup>, Ashraf Ali Seddique<sup>2</sup>, Shinji Nakaya<sup>3</sup>, Noritoshi Morikawa<sup>4</sup>

<sup>1</sup>Harue Masuda, <sup>2</sup>Jessore Science and Technology University, <sup>3</sup>Faculty of Engineering, Shinshu University, <sup>4</sup>AIST

Ganges delta plain has been known as the largest arsenic contaminated groundwater affected area in the world. Mechanism of the arsenic contaminated groundwater formation is explained by microbial reduction-dissolution of Fe-oxyhydroxides, which adsorb As. However, we proposed chemical weathering of As-bearing detrital biotite or chlorite was the mechanism to release As into the groundwater. Also, anthropogenic activity such as excess use of groundwater would promote the As release into the groundwater, although the relationship has not been revealed until present. In this study, actively recharging area in Sonargaon, Bangladesh was targeted to document groundwater aquifer structure, primary host mineral of arsenic, change of the As host in the aquifer sediments, recharging age of the contaminated groundwater, and the relation to anthropogenic activity.

Core drilling and test tube well drilling were performed at the area close to the highest arsenic polluted well (1.2 mg/L As). In this area, the arsenic contaminated groundwater occurs in the Holocene aquifer divided by the underlying impermeable clay layer at -30 to -40 m depth from the uncontaminated Pleistocene aquifer. While, the impermeable clay layer lacks and the two aquifers directly contacts beneath this site. Recharging age of >800 mg As contaminated groundwater is after 1990, implying that the lowering hydropressure due to excess use of groundwater of the Pleistocene aquifer promotes vertical infiltration of surface water to release arsenic into the Holocene aquifer.

Arsenic in the contaminated aquifer is mostly fixed in insoluble phases including silicate and sulfide minerals, and the primary host phase is chlorite. While, the arsenic in and adsorbed onto the Fe-oxyhydroxides increases at the depth where the groundwater level changes. The As(III)/As(V) (0.4:0.6) of groundwater at -5m depth is the same as those of the chlorite, indicating that the arsenic is released via concordant dissolution of this mineral. The As(III) ratio becomes 0.95 below -10 m depth, and the reduction of groundwater promotes the reduction of arsenic. The release of arsenic is most active between -5 and -10 m depth, where the oxygen penetrates into the uppermost part of the groundwater.

Thus, the arsenic contaminated groundwater of the study area was formed via chemical weathering of detrital Fe(II) enriched and As-bearing chlorite promoted by the recently activated infiltration of aerobic groundwater. Reductive condition of the groundwater prompts the reduction of arsenic, however, is not essential as a release of arsenic. Since the chlorite is known as a major mineral in the arsenic contaminated groundwater aquifer sediments, this mechanism can be the generally earliest stage of arsenic contaminated groundwater in the Ganges delta plain.

Keywords: Ganges delta, arsenic contaminated groundwater, chlorite, chemical weathering, sequentially extracted chemical analysis

(May 20-25 2012 at Makuhari, Chiba, Japan)

©2012. Japan Geoscience Union. All Rights Reserved.



Room:101A



Time:May 22 13:45-14:00

### Relationship between critical depth and residence time as controlling factors to retention and release of nutrient

SHIMIZU, Yuta1\*, ONODERA, Shin-ichi1

<sup>1</sup>Graduate School of Integrated Arts and Sciences, Hiroshima University

Generally, nutrient cycle within river system could be easily affected by impoundments and natural lakes due to retention by biogeochemical process. Capacity of nutrient retention depends on depth and residence time. Once impoundments start to receive nutrient into own water bodies, the capacity would be decreased due to its getting shallow. Someday, impoundments would turn sink to source beyond turning point. In this study, we defined the turning point as the Critical Depth. The objective of this research is to clarify the relationship between critical depth and residence time as controlling factor to retention and release of nutrient using numerical model. The study site is the Hayata reservoir which is located in the Takaya watershed, western Japan. It has the depth of 1.5m, the volume of  $2.1 \times 10^4 \text{m}^3$  and the residence time of approximately 2days. Numerical estimation were conducted in 4 scenarios with deferent depth (0.5m, 1m, 2m and 3m) using 1D eco-hydrodynamics model which is developed by CRW, the University of Western Australia. The results indicate that nitrogen has trapped only 3% of total inflow in the scenario of 0.5m while 41%-48% of total inflow in other scenarios (1-3m). Though phosphorus has trapped 23%-31% of total inflow in three scenarios (1-3m), has released 113% of inflow in the scenario of 0.5m. Consequently, the critical depth was conducted to 0.33m and 0.59, nitrogen and phosphorus, respectively. The results also suggested that there is a relationship between critical depth and residence time.

Keywords: Nutrient, Reservoir, Critical water depth, Retention, Release

(May 20-25 2012 at Makuhari, Chiba, Japan)

©2012. Japan Geoscience Union. All Rights Reserved.

AHW30-11

Room:101A

Time:May 22 14:00-14:15

# Diffusion pattern of red soil runoff on a bay reef flat, Okinawa-jima Island, using delta13C and delta15N.

KOBA, Motoharu<sup>1\*</sup>, KITAKUBO, Yumiko<sup>1</sup>, NAKATSUJI, Mao<sup>1</sup>

#### <sup>1</sup>Kansai University

In Okinawa, sudden farmland development of sugar cane and pineapple advanced around from the 1972 Okinawa Mainland Reversion, and red soil runoff was with the times to accept an environmental problem critically here. In 1994 the Okinawa Red Soil Flowout Prevention Regulations were established, but a red soil runoff is still observed at the time of the heavy rain at a river and the shore. Therefore, We need to evaluate carbon of the land origin deposits observed in boring cores and sea bottoms to contribute somewhat to environmental estimation improvement.

Haneji Inland Sea is a rare case of inland bay environment in Okinawa. We collected the outer layer deposits of the dozens of centimeters thickness on two ca. 350 m long vertical longitudinal sections during the low tide of the summer of 2011 in the southern tidal flat of Yagachi-jima Island. We used GPS and a total station for surveying.

Almost all land source deposits, which spread out in this tidal flat, are supplied from Yagachi-jima Island where cane fields spread through. Hermatypic coral does not inhabit near here, but a bay reef flat exists beneath this tidal flat from former air photos. The upper fine sandy layer is ca. 20 cm thick, and the lower gravelly layer is composed of mollusk shells without matrix sand. Sand ripples are well developed on the tidal flat. The upper sandy layer is well sorted and shows planer or trough laminations. The mud parts were observed in form of mud drape. We mainly present the stable carbon/nitrogen isotope ratios of these mud sediments.

We show the results of research of this stable carbon isotope ratio next (an attached figure of reference). The cross axis on the charts shows the distance from the coastline.

Please refer to a lower chart below. The most landward sampling point was located in distance of 21m from the coastline, and the result of a measurement of the delta 13C was -19.6 permil in a red soil layer covered by the sandy layer more than 10 cm thick. The isotope ratios of the sandy layer increase as leaving the coastline. One logistic curve was recurred (0.9652 decision coefficient), and converged to -9.8 permil at approximately 500m.

Please refer to an upper figure next. Stable isotope ratios measured from the deposits are concerned to reflect mixing ones between land water mass (L) and seawater mass (S): alpha L + (1-alpha) S, and are expressed as (-19.6) alpha+ (-9.8) (1 - alpha). In this upper figure, a logarithm regression curve was obtained. As a matter of course, the land source sediment disappears at approximately 500m. For reference, the -9.8 permil value accords with adhesive alga along the shore.

As supposed from particle size distributions and sedimentary structures, the distribution tendency of the stable carbon isotope ratios provided here shows dilution's and diffusion's results after red soil was supplied to the sea area till now. In other words, it may be said that the environment where red soil is, so to speak, continuously supplied brings about this result.

There was much weight about some samples, and a spectrum had got out of the scale, and it was totally three points among seven points, one point from a landward edge and two points from a seaward edge, but nitrogen isotope ratios delta 15N are all 5.7 permil. This may show the specific possibility of the basin in the origin of the red soil outflow and may divide tongues or aprons of deposits in a bay or boring core.

Keywords: red soil runoff, bay reef flat, particle size distribution, stable isotope ratios of C and N, Okinawa's Haneji inland sea

# Japan Geoscience Union Meeting 2012 (May 20-25 2012 at Makuhari, Chiba, Japan)

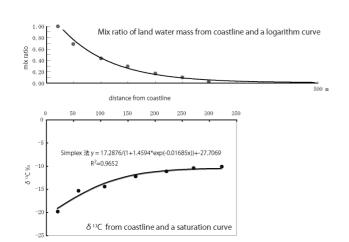
©2012. Japan Geoscience Union. All Rights Reserved.



AHW30-11

Room:101A

Time:May 22 14:00-14:15



(May 20-25 2012 at Makuhari, Chiba, Japan)

©2012. Japan Geoscience Union. All Rights Reserved.

AHW30-12

Room:101A



Time:May 22 14:15-14:30

### Characteristics of nutrient change via submarine groundwater discharge at large tidal flat.

ONODERA, Shin-ichi<sup>1\*</sup>, SAITO, Mitsuyo<sup>2</sup>, ONISHI, Koki<sup>1</sup>, SHIMIZU, Yuta<sup>3</sup>, JIN, Guangzhe<sup>1</sup>, Minoru Tokumasu<sup>3</sup>, TANIGUCHI, Makoto<sup>4</sup>

<sup>1</sup>Graduate school of Integrated Arts and Sciences, University of Hiroshima, <sup>2</sup>Center for marine environmental studies, University of Ehime, <sup>3</sup>Saijo City Office, <sup>4</sup>Research Insutitute for Humanity and Nature

Many previous researched had reported the significant nutrient supply by the submarine groundwater discharge. To clarify spatial variation of nutrient discharge in one of a largest tidal flat of Seto Inland Sea, we observed subsurface flow and dissolved nitrogen, phosphorus, and silica, using piezometer and tracer method. The study area is located on Saijo city, Ehime prefecture, western Japan. The tidal flat has the width and length of 1km. We installed three piezometers for observing water potentials, and we collected pore water samples at the about 50 plots. In addition, 222Rn concentrations of seawater were monitored in front of the tidal flat.

The 222Rn and salinity of pore water indicated that discharges of shallow groundwater at the landside and deep groundwater at the shoreside of the tidal flat, respectively. The discharge volume was larger in shallow groundwater than in deep groundwater. The nutrient included the nitrogen as well as phosphorus and silica. Based on these observations, the large contribution of nutrient was confirmed from groundwater to this coastal area. The temporal variation of 222Rn indicated that shallow and deep groundwater affected to offshore before and after the low tide, respectively. The time lag between shallow and deep groundwater discharge was about 4 to 6 hours.

Keywords: large tidal flat, vertical distribution, nutrient, submarine groundwater discharge

(May 20-25 2012 at Makuhari, Chiba, Japan)

©2012. Japan Geoscience Union. All Rights Reserved.

AHW30-13

Japan Geoscience Union

Room:101A

## Evaluation of the effect of submarine groundwater discharge on the coastal lower tropic ecosystem in the Seto Inland Sea

SAITO, Mitsuyo<sup>1\*</sup>, ONODERA, Shin-ichi<sup>2</sup>, Minoru Tokumasu<sup>3</sup>, ONISHI, Koki<sup>2</sup>, YOSHIKAWA, Masashi<sup>2</sup>, Guangzhe Jin<sup>2</sup>, SHIMIZU, Yuta<sup>2</sup>

<sup>1</sup>JSPS PD, CMES, Ehime Univ., <sup>2</sup>Grad. School of Hiroshima Univ., <sup>3</sup>Saijo City

Recent studies have revealed that submarine groundwater discharge (SGD) is one of the important pathways for nutrients to the coastal ecosystems. Seto Inland Sea is the largest semi-enclosed coastal sea in Japan. Recently, some researchers tried to evaluate SGD at the specific area of the Seto Inland Sea by field research and numerical model approach. Nevertheless, its effect on the coastal ecosystem is still not clear. The objective of the study is to evaluate the effect of SGD on coastal lower tropic ecosystems in the Seto Inland Sea. The study area is southwestern part of the Hiuchi-Nada located in central part of the Seto Inland Sea. There is no input of large river into this area, whereas the terrestrial area is characterized by abundant groundwater recharged in mount Ishizuchi, which is the highest mountain (1982m) in western Japan.

The special distribution of the concentrations in radon (222Rn) and nutrients suggest that nutrient supply by SGD occurs around the tidal flat area and near the coastline. Nitrogen stable isotope ratio (d15N) of seaweeds harvested in the coastal area indicates that they uptake the nitrogen derived from groundwater and river water as well as seawater. Besides, relatively low d15N of seaweeds collected near the submarine fresh water spring suggests the effect of groundwater-derived nitrogen with low d15N. It means groundwater would be one of the important pathways for nitrogen from terrestrial area to the coastal lower tropic ecosystems in the study area.

\*This research was supported by the research grant for young scientists from Nissay financial group in 2010.

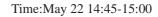
Keywords: submarine groundwater discharge, coastal lower tropic ecosys, seaweed harvesting, Seto Inland Sea

(May 20-25 2012 at Makuhari, Chiba, Japan)

©2012. Japan Geoscience Union. All Rights Reserved.

AHW30-14

```
Room:101A
```



apan Geoscience Union

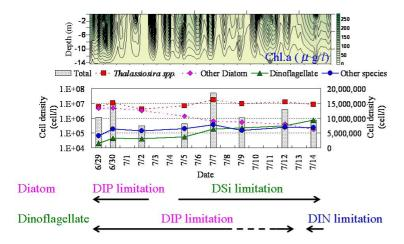
### Short time variation of phytoplankton species in the Yodo River

HAYASHI, Mitsuru<sup>1\*</sup>, Momoko Kimura<sup>1</sup>, Kenji Tarutani<sup>2</sup>

<sup>1</sup>Kobe Univ., <sup>2</sup>FEIS

Chlorophyll a. concentration, water temperature, photon in the water and other related parameters were observed every 10 minutes during 16 days in Yodo River estuary in Japan. Cell density of each species of phytoplankton and nutrient concentrations were also observed every two or three days. And the factors of the temporal variation of composition of phytoplankton species were analyzed. However, the ratio of diatom decreased and the ratio of dinoflagellate increased. Growth of dinoflagellate was limited by phosphorus throughout the term. The limiting nutrient of diatom growth was phosphorus at first and was changed to silicate. When phosphorus limited the growth of phytoplankton, diatom had advantage because the half saturation constant is smaller. After growth of diatom began to be limited by silicate, dinoflagellate grew more due to the decrease in phosphorus concentration. Moreover, because water temperature also increased, environment for growth of dinoflagellate became good. The factors of dinoflagellate increase are the limitation of the diatom growth by silicate and the water temperature rise.

Keywords: Yodo River, Phytoplankton



(May 20-25 2012 at Makuhari, Chiba, Japan)

©2012. Japan Geoscience Union. All Rights Reserved.

AHW30-P01

Room:Convention Hall



Time:May 22 17:15-18:45

### Topographical variation of soil respiration in a warm-temperate evergreen forest in Kumamoto Prefecture, western Japan.

TAMAI, Koji<sup>1\*</sup>, SHIMIZU, Takanori<sup>1</sup>, OHNUKI, Yasuhiro<sup>1</sup>, ISHIZUKA, Shigehiro<sup>2</sup>

<sup>1</sup>Forestry and Forest Products Research Institute, <sup>2</sup>Kyushu Research Center, Forestry and Forest Products Research Institute

The soil respiration rate was measured in four plots in different topological locations at the top, upper, middle, and base of a south-facing slope in the Kahoku Experimental Watershed, located in Yamaga, Kumamoto Prefecture. The soil moisture content ratio and soil temperature were also monitored. No large difference in soil temperatures was recognized among the four plots. By contrast, very large differences in soil moisture were found in the four plots. The soil was wetter in the plots located lower on the slope. The estimated annual soil respiration rate was much lower (around 60%) in the base plot, compared with the middle plot. This was thought to occur because the decelerating effect of soil characteristics on soil respiration exceeded the accelerating effect of wetter soil.

Keywords: Slope Scale, Forest Soil

(May 20-25 2012 at Makuhari, Chiba, Japan)

©2012. Japan Geoscience Union. All Rights Reserved.

AHW30-P02

Room:Convention Hall

Time:May 22 17:15-18:45

### Major and trace elements behavior in two forest watersheds in the Kanto region

ITOH, Yuko<sup>1\*</sup>, Masahiro Kobayashi<sup>1</sup>, Shuichiro Yoshinaga<sup>2</sup>

<sup>1</sup>FFPRI, <sup>2</sup>FFPRI. Kyusyu

Atmospheric deposition supplies some nutrients to forest ecosystem, serving as a source of reactive nitrogen, sulfur and the toxic metals. Although nitrogen and sulfur have been deposited in Japan as well as in Europe and North America, the impacts of the deposition of reactive N and S such as acidification of surface water and forest decline have not been reported yet. Itoh et al. (2004) reported high nitrate concentrations in stream waters mostly on the periphery of metropolitan Tokyo in Japan. In these forest watersheds, a high level of reactive nitrogen deposition may enhance the nitrification process and thereby acidify the forest soils. In turn, soil acidification can cause increased solubility of metals in the forest soil. In the surface forest soil layer, heavy metals derived from the atmosphere and mainly anthropogenic sources have been accumulating for long time in Japan (Itoh et al., 2007). The increasing mobility of the metals could pollute stream water or ground water, and thus damage the forest ecosystems in the future.

The objective of this study was to compare the behavior of potentially toxic metals in forest soil profiles in two forest sites: the Tsukuba experimental forest watershed and the Katsura experimental forest watershed. Two soil profiles were studied at Tsukuba and one soil profile at Katsura. Soil solution was collected from suction cups (PTFE) installed at each plot at depths form 10 cm to 100 cm. Concentrations of metals were determined using an inductively coupled plasma mass spectrometer (Agilent 7500). The soil solutions were acidic at Tsukuba. The pH values of soil solution did not increase from the surface soil layer to deeper layers (< pH 4.5). Elevated nitrate leaching from the rooting zone was also observed. At Tsukuba, the concentrations of metals (Al, Pb, Cd, Cu, and Zn) were significantly higher than those at Katsura. Higher N deposition loads from the atmosphere and higher nitrification rate in the soils were also observed at Tsukuba. Therefore, the acidification of soil resulting from nitrate leaching may increase the mobility of metals in the soils. However, surface water acidification and high losses of metals from forest ecosystems have not been detected yet.

(May 20-25 2012 at Makuhari, Chiba, Japan)

©2012. Japan Geoscience Union. All Rights Reserved.

AHW30-P03

Room:Convention Hall



Time:May 22 17:15-18:45

# Evaluation of the process of determining sediment yield in forested slopes with different forest floor cover percentage

WAKAMATSU, Takashi<sup>1\*</sup>, Hideshi Ikeda<sup>1</sup>, Ko Nakaya<sup>1</sup>, Seiya Abe<sup>1</sup>

<sup>1</sup>central research institute of electric power industry

Recently, forest management, especially thinning, has not been conducted fitly in Japanese forest area. In unmanaged Japanese cypress plantations, where the weak penetration of sunlight into forest plantations results in poor growth of understory vegetation, soil erosion has been a serious problem. Many studies have reported the protective effects of forest floor cover on soil erosion. However, mechanism of preventing soil erosion by floor cover is not fully understood. To evaluate the effects of forest floor cover on the process of determining sediment yield in forested slopes, we measured rainfall, surface runoff, soil splash detachment and sediment yield which are considered to closely link with sediment yield in two kinds of forest stands consisting of Japanese cypress (CY:Chamaecyparis obtusa) with poor floor cover and Konara oak (KO:Quercus serrata Thunb.) with dense floor cover, which is located in Gunma Prefecture, Japan. The intensive observation was conducted from June 2010 to August 2011. The forest floor cover percentage (FCP) in CY were between 73 and 87%, on the contrary, that in KO was were about 100% during observation periods. Soil splash detachment was by about six times higher in CY than in KO, although the kinetic energy of raindrops measured below the canopies was almost equal in both sites. This indicates that the higher FCP in KO caused reducing raindrops impact to soil surface and contributed to preventing of soil splash detachment. Sediment yield was by about one order higher in CY than KO, and positively correlated with soil splash detachment in both sites. Maximum intensity of surface runoff was higher in CY than KO, and positively correlated with sediment yield in CY. These results suggest that higher sediment yield in CY was responsive for higher intensity of surface runoff, which contributes to transporting of soil detached by raindrop impact, as well as for higher splash detachment in CY.

Keywords: Soil erosion, Forest floor cover, Surface runoff, Cypress plantation, Soil splash detachment, Sediment yield

Japan Geoscience Union Meeting 2012 (May 20-25 2012 at Makuhari, Chiba, Japan)

©2012. Japan Geoscience Union. All Rights Reserved.

AHW30-P04

Room:Convention Hall



Time:May 22 17:15-18:45

### Classification of soil erosion patterns on grazing pastures

NAKAO, Seiji<sup>1\*</sup>, SASAKI Hiroyuki<sup>1</sup>, YAMAMOTO, Hiroshi<sup>2</sup>

<sup>1</sup>Institute of Livestock and Grassland Science, NARO, <sup>2</sup>Agricultural Research Center for Western Region, NARO

Title:Classification of soil erosion patterns on grazing pastures Affiliation:Institute of Livestock and Grassland Science, NARO Agricultural Research Center for Western Region, NARO Author:Seiji Nakao,Hiroyuki Sasaki,Hiroshi Yamamoto

Keywords: grazing pasture, soil erosion

(May 20-25 2012 at Makuhari, Chiba, Japan)

©2012. Japan Geoscience Union. All Rights Reserved.

AHW30-P05

Room:Convention Hall

Time:May 22 17:15-18:45

#### The effects of typhoon on nitrate concentration in stream water during storm and poststorm

SHINOMIYA, Yoshiki<sup>1\*</sup>, KOBAYASHI Masahiro<sup>1</sup>, TSUBOYAMA Yoshio<sup>1</sup>, TAMAI Koji<sup>1</sup>, SAWANO Shinji<sup>1</sup>, OHDOSHI Kunio<sup>2</sup>, YOKOYAMA Yuichi<sup>3</sup>, NAKAYAMA Kenji<sup>3</sup>

<sup>1</sup>Forestry and Forest Products Research Institute, <sup>2</sup>Kochi University, <sup>3</sup>Yonden Consultants Co., Inc.

The nitrogen is an important resource in the forest ecosystem, and the nitrogen constituent that flows out outside from a forested catchment through stream water becomes a loss for the forest ecosystem. It is undesirable that the nitrogen flows out from a forest voluminously from the viewpoint of the water quality control of the river. In general, the nitrogen runoff from a forested catchment tends to increase as the rainfall increases. Therefore, it is expected that a large amount of nitrogen flows out when there is a large amount of rainfall by the typhoon. A long term influence, the nitrate concentration in stream water rises for several years after the typhoon, was reported. According to the climatic change, the increase of frequency of a more powerful typhoon is pointed out. In this study, the short-term (during storm and post-storm) influence of the typhoon on the nitrate concentration in stream water was investigated based on the observation in two or more domestic forested catchments.

Our study carried out in four experimental basins. YS and HT catchments are located in Kochi Prefecture and KFC and KHC catchments are Ibaraki Prefecture. At each catchment, the amount of the runoff water was measured and the stream water during the typhoon was collected with the automatic water sampler at chiefly 1-2 hours intervals. After it had filtered it, nitrate concentration was analyzed by the ion chromatography methods. The sampling at the runoff according to the typhoon of the total rainfall 133 mm July, 2011 in KFC and the KHC catchment of the total rainfall 212 mm May, 2011 in the HT catchment of the total rainfall 247 mm June, 2004 in the YS catchment and total rainfall 289 mm August of the same year, total rainfall 742 mm August of the same year, and total rainfall 133 mm September of the same year and total rainfall 206 mm September of the same year was done.

The nitrate concentration in stream water at KFC and the KHC catchment rose as the amount of the runoff water increased the concentration, and became the maximum concentration around the discharge peak. Afterwards, the concentration has decreased gradually decreasing in the amount of the runoff water. This variability pattern looked like nitrate concentration variability pattern that had been observed at the runoff of the total rainfall 189 mm of Ohrui et al., (1992) and of the total rainfall 291 mm by Muraoka and Hirata(1988). On the other hand, although the nitrate concentration in stream water increased during the former half of the deluge, it decreased remarkably at mid to the latter half of that in YS and HT catchments. An extremely low concentration continued for at least one week or more. A remarkable decrease in nitrate concentration of the runoff water by the typhoon was similar to the case with Zhang et al.(2007) with the total rainfall 182 mm. As mentioned above, it was shown that the influence of the typhoon on nitrate concentration in stream water during typhoon and post-typhoon was different domestically. In YS and HT catchments, the runoff of the nitrate is not generated during several days at least after the typhoon. The difference of the response of such a catchment may influence the annual nitrogen exports. It is expected that the influence of the typhoon on nitrate is different because of not the original characteristic of each catchment but the regional characteristic of such as a geology, terrains, and soils, judgement from that same variation patterns are observed in the same region.

Keywords: typhoon, streamwater, nitrate

(May 20-25 2012 at Makuhari, Chiba, Japan)

©2012. Japan Geoscience Union. All Rights Reserved.

AHW30-P06

Room:Convention Hall



Time:May 22 17:15-18:45

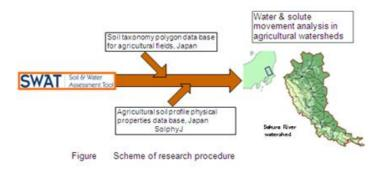
# Application of SWAT using the Japanese soil taxonomy of agricultural fields and SolphyJ to the Sakura River watershed

YOSHIKAWA, Seiko<sup>1\*</sup>, ASADA, Kei<sup>1</sup>, Sadao Eguchi<sup>1</sup>

<sup>1</sup>Natl. Inst. Agro-Environ. Sci.

To apply SWAT to agricultural watersheds in Japan, the soil taxonomy polygon data for agricultural fields and the SolphyJ (Agricultural soil profile physical properties database, Japan) were utilized as input data. The procedure was applied to the Sakura River watershed in Ibaraki to simulate water and N and P movements. As a first approximation, river flow by SWAT reasonably agreed with the measured one by changing physical parameters relating river water flow, although irrigation and drainage to paddy fields, occupying 30% of all the area, were not taken into account. The N and P movements were difficult to be simulated by the current version of SWAT that does not consider the physical and chemical processes occurred in ponded water in paddy fields.

Keywords: SolphyJ, SWAT, soil taxonomy of agricultural fields, paddy field



(May 20-25 2012 at Makuhari, Chiba, Japan)

©2012. Japan Geoscience Union. All Rights Reserved.

AHW30-P07

Room:Convention Hall



Time:May 22 17:15-18:45

## Spatial distribution characteristic and seasonal change of $N_2O$ in the groundwater of an agricultural catchment

ONISHI, Koki<sup>1\*</sup>, ONODERA, Shin-ichi<sup>1</sup>, SAITO, Mitsuyo<sup>2</sup>, SHIMIZU, Yuta<sup>1</sup>, YOSHIKAWA, Masashi<sup>1</sup>

<sup>1</sup>Graduate School of Integrated Arts and Sciences, Hiroshima University, <sup>2</sup>Center for marine environmental studies, Ehime University

The distribution characteristics of nitrous oxide (N<sub>2</sub>O) in an unconfined aquifer was examined based on the change of concentrations in N<sub>2</sub>O, nitrate-nitrogen (NO<sub>3</sub><sup>-</sup>-N), and other chemical components with the groundwater flow in an agricultural catchment affected by the significant fertilizer application. N<sub>2</sub>O concentrations were about 10ug L<sup>-1</sup> in the upstream area, and they were positively correlated with NO<sub>3</sub><sup>-</sup>-N concentrations. These results suggest that the nitrification process influences N2O concentrations in the upstream area. On the other hand, in the downstream area, N<sub>2</sub>O concentrations in the deeper groundwater (>15m) were significantly high (40ug L<sup>-1</sup>), while they were very low in the shallower groundwater (<15m) (below the detection limit). The spatial distributions of DO and DOC suggest that the shallower groundwater is characterized by the strong reducing condition and high organic carbon content compared with the deeper groundwater. These results suggest that the complete denitrification process (NO<sub>3</sub><sup>-</sup>-N<sub>2</sub>) occurred in the shallower groundwater, while the incomplete denitrification process causes the increase of N<sub>2</sub>O concentrations in the deeper groundwater. This investigation was conducted in April. Furthermore, the second investigation was conducted in December. The result in wet season was compared with the result in dry season.

Keywords: groundwater, N2O, denitrification, nitrification, agricultural catchment

(May 20-25 2012 at Makuhari, Chiba, Japan)

©2012. Japan Geoscience Union. All Rights Reserved.

AHW30-P08

Room:Convention Hall

Time:May 22 17:15-18:45

### Estimation of nutrient flux in the Yamato watershed using SWAT model

ONISHI, Koki<sup>1\*</sup>, SHIMIZU, Yuta<sup>1</sup>, ONODERA, Shin-ichi<sup>1</sup>, SAITO, Mitsuyo<sup>2</sup>, YOSHIKAWA, Masashi<sup>1</sup>

<sup>1</sup>Graduate School of Integrated Arts and Sciences, Hiroshima University, <sup>2</sup>Center for marine environmental studies, Ehime University

The long-term variation of nutrient flux in the Yamato watershed was estimated using the SWAT model. The results indicate that estimated nutrient flux during flood event is much higher than it was estimated by previous method. Furthermore, nutrient source has been traced by the SWAT and the results indicate that there are different sources between flood events and ordinary flow.

Keywords: water pollution, river, nutrient, SWAT, dissolved nitrogen

(May 20-25 2012 at Makuhari, Chiba, Japan)

©2012. Japan Geoscience Union. All Rights Reserved.

AHW30-P09

Room:Convention Hall



Time:May 22 17:15-18:45

## Nutrient transport with the river water-groundwater interaction in the tidal reach of the Yamato river basin

SAITO, Mitsuyo<sup>1\*</sup>, ONODERA, Shin-ichi<sup>2</sup>, YOSHIKAWA, Masashi<sup>2</sup>, ONISHI, Koki<sup>2</sup>, SHIMIZU, Yuta<sup>2</sup>

<sup>1</sup>JSPS PD, CMES, Ehime Univ., <sup>2</sup>Grad. School of Hiroshima Univ

In tidal reaches of river basins, river water levels fluctuate significantly with the seawater intrusion. It may enhance the river water-groundwater interaction and the associated change in dynamics of nutrients. However, effects of the nutrient transformation in tidal reaches on the nutrient load from river to the sea have not been fully evaluated in previous studies. Therefore, we tried to clarify the characteristics of the nutrient transport with the river water-groundwater interaction in the tidal reach of the Yamato river basin flowing into the Osaka bay.

We conducted the field survey from the river mouth to the 6<sup>-7</sup>km upstream area. Spatial variations in radon (222Rn) concentrations and the difference of hydraulic potential between river waters and the pore waters suggest that the groundwater discharges to the river channel in the upstream area. In contrast, the river water recharged the groundwater near the river mouth area. It may be caused by the lowering of groundwater level associated with the excess abstraction of groundwater in the urban area. The result also implies the seawater intrusion would accelerate the salinization of groundwater. The spatial and temporal variations in nutrient concentrations indicate that nitrate-nitrogen (NO3-N) concentrations changed temporally and it negative correlated with dissolved organic nitrogen (DON) concentrations. Inorganic phosphorous (PO4-P) concentrations showed the increasing trend with the increase of the river water level.

\*This research was supported by the research grant for the recovery and creation of Osaka bay in 2011.

Keywords: tidal reach, river water-groundwater interaction, nutrient transport

(May 20-25 2012 at Makuhari, Chiba, Japan)

©2012. Japan Geoscience Union. All Rights Reserved.

AHW30-P10

Room:Convention Hall

Time:May 22 17:15-18:45

### Nutrient regeneration at seawater-groundwater interface zone in Gulf of Etajima and Gulf of Jakarta.

YOSHIKAWA, Masashi<sup>1\*</sup>, ONODERA, Shin-ichi<sup>2</sup>, Hendra Bakuti<sup>4</sup>, SAITO, Mitsuyo<sup>3</sup>, Rachmat Fajar Rubis<sup>4</sup>, Robert M. Dellinom<sup>4</sup>

<sup>1</sup>Graduate School of Integrated Arts and Science, Hiroshima University, <sup>2</sup>Faculty of Integrated Arts and Science, Hiroshima University, <sup>3</sup>Center for marine environmental studies, Ehime University, <sup>4</sup>Indonesia Institute of Science, LIPI

Tidal pumping is one of the most important factors for nutrient load in local tidal zone. Although most of Submarine Groundwater Discharge (SGD) is recirculated seawater (RSGD), nutrient supply via RSGD is much higher by nutrient regeneration such as remineralization than river discharge or Fresh SGD (Santos et al.2009). Before now, SGD is remarked as important source of nutrients for marine environment. However there are few researches of comparing with different hydrological condition in standing the sight of nutrient production via seawater recirculation due to tidal pumping. So in this research, we focused on the range of tidal fluctuation, and estimate the nutrient supply via SGD by comparing with Gulf of Etajima that has a large tidal fluctuation and Gulf of Jakarta that has a small one.

This study is operated during 9 July 2011 to 10 July 2011 at tidal coast in the north side of Etajima, Hiroshima pref. and during 23 Aug 2011 at tidal coast in Gulf of Jakarta, Indonesia. This area is a granite island located Seto inland sea which is a semienclosed sea. Annual precipitation is about 1100mm. Although river discharge is about 10% of rainfall, groundwater discharge is about 20-40% of rainfall (Onodera, 2008). And this area has a large tidal fluctuation. Observed maximum tidal fluctuation is about over 2m. On the other hand, Gulf of Jakarta has small tide fluctuation. In this area, annual precipitation is about 1800mm but, most of rainfall is just only rainy season. This observation is operated at dry season. Therefore in our expectation, almost no FSGD exist.

222Rn was measured at 80m offshore from land in Etajima. On the other hand, it was measured at 40m offshore from high tide mark in Jakarta. The flow rate of seawater was measured by laser Doppler anemometer (WH-ADCP: Teledyne RD instruments). Water samples were filtered with syringe filter. After sampling, water samples were preserved in cooler box. After observation, samples were taken back to laboratory, and frozen immediately. And we analyzed the nutrients by flow injection type spectral photometer (SwAAt, made by BLTEC), dissolved anion by ion chromatography. In this study, we estimated the nutrients flux via mixed SGD with FSGD and RSGD, and their flow rate by calculated mass balance of 222Rn, Cl-, SiO2-Si. Nutrient supply and productions via each SGD were estimated from the endmember of salinity for seawater and groundwater.

Keywords: tidal zone, tidal fluctuation, nutrient production, submarine groundwater discharge

(May 20-25 2012 at Makuhari, Chiba, Japan)

©2012. Japan Geoscience Union. All Rights Reserved.

AHW30-P11

Room:Convention Hall



Time:May 22 17:15-18:45

# Changes of the mitorogen pollution problem accompanying human work from the field survey example by LHG of Hosei Univ.

KODERA, Koji1\*, MORIMOTO, Yoichi2

<sup>1</sup>Department of Geography, Hosei University, <sup>2</sup>Graduate School, Hosei University

#### 1 Introduction

In Hosei University, the field survey has been continued from the viewpoint of "water [ accompanying human work ] environmental" change in various areas in and outside the country.

From signs that water pollution progresses at the high-growth era of the 1950-1960s, The observation result obtained by just busying oneself with human-wave tactics by the development of laws centering on Water Pollution Control Law after the 1970s to the present condition complicated from the relation between the time improved quickly and various public works after that, etc. is left behind.

#### 2 Water Pollution of City Region, and Nitrate Nitrogen Contamination

Taking advantage of what Dr. Mitsui succeeded for underground water survey record of Musashino Plateau where Dr. Shinkichi Yoshimura was investigated energetically in the 1930s, after that, investigation of the groundwater, springwater, and river water of this area was continued repeatedly, and many students summarized the result as a graduation thesis and master's thesis, and have announced also at the society.

These days, as a part of Ministry of Education, Culture, Sports, Science and Technology scientific frontier promotion enterprise "research on reproduction of the waterside space in a city", over 2004- 2007, the field survey for the wide range area of the metropolitan area is performed, and it is collecting into "the water environment of the city zone" (2005), etc.

Although Moriki etc(2009). who were especially summarized about the Shingashi river based on continuous results of an investigation are the main results, it is the mere part which is dedicated by the paper and it is a subject how huge search record will be utilized from now on. It is clear that the nitrate nitrogen accumulated into groundwater over many years has had big influence on the water quality of river water. The nitrogen problem has changed from remarkable concentrated contamination to field contamination and concentrated contamination in the different form has also been tackled.

Changes of the nitrogen pollution problem are summarized based on those examples.

#### 3 Big River Basin

About the big river basin, it is divided roughly into the research on what was advanced as part of the database research by the workgroup in two or more societies (especially the association of Japanese Geographers), and the small basin standard physical unit GIS material-recycling model construction for basin management from classic and comprehensive investigation.

1) water environmental database

2) The joint research about Nogawa with the Oka laboratory of civil engineering and Onodera laboratory of Hiroshima Univ. I think that it is utilizable for nitrogen problem analysis.

#### 4 Peninsula, Island, and Agricultural Area

In an agricultural area, research which arrives at the present condition and the measure against the nitrogen contamination according to the land use and fixture situation has been advanced to the Lords, such as a peninsula and an island. As an area, they are Boso Peninsula, Miura Peninsula, the Shimabara peninsula, Ishigaki Island, Miyako Island, etc. If there continues to be an opportunity, I would like to continue, since a concrete and dense result is obtained although the periodical observation for grasping seasonal change and the burden of fixture investigation are heavy.

#### 5 Conclusion

Although the Ministry of Environment added nitrate nitrogen and nitrous acid nitrogen to the environmental standards item concerning water pollution in 1999 and regulation was begun, the excess rate of environmental standards is projected and industrial, administrative and academic sectors people's cooperation and collaboration are called for. I would like to also examine the problem of the countermeasures-against-groundwater-contamination promotion plan by national nitrate and nitrous acid nitrogen, and to continue the continue argument.

Keywords: nitrogen pollution problem, high-growth era, water pollution, environmental standards, public works, geographical infomation system

(May 20-25 2012 at Makuhari, Chiba, Japan)

©2012. Japan Geoscience Union. All Rights Reserved.

AHW30-P12

Room:Convention Hall



Time:May 22 17:15-18:45

# Characteristics of groundwater chemical composition on Ryukyu limestone region in southern part of Okinawa

NAKANO, Takuji1\*, YASUMOTO, Jun1

<sup>1</sup>University of the Ryukyus, Faculty of Agriculture

The study area is located in the southern part of Okinawa Main Island, Japan, where Ryukyu limestone is extensively distributed. In this study field surveys were conducted to examine the characteristics of groundwater quality over a wide coastal area with agricultural land use We studied the characteristics of groundwater chemical composition (the four major cations (Na+, K+, Mg2+, Ca2+) and four major anions (Cl-, HCO3-, SO42-, NO3-)) in this region by using observation data at springs and observation wells. It was found that the chemical composition showed CaHCO3- type of groundwater from limestone aquifer where CaCO3 dissolution was predominant process yielding atypical bird-like shape in the Stiff diagram. The other components of groundwater also were indicated high concentrations so that the compositions waere dominated by Na+ and Cl- reflecting salt water and NO3-N and SO42- related agricultural land use in this area.

Keywords: Groundwater, Chemical composition, Ryukyu limestone

(May 20-25 2012 at Makuhari, Chiba, Japan)

©2012. Japan Geoscience Union. All Rights Reserved.

AHW30-P13

Room:Convention Hall



Time:May 22 17:15-18:45

## The origin of sulfate ion in groundwater at the Higashi-Hachimantai area, Investigation using sulfur isotopic ratio

SUZUKI, Hidekazu<sup>1\*</sup>, TASE, Norio<sup>2</sup>

<sup>1</sup>1Dep. of Geography, Komazawa Univ., <sup>2</sup>Faculty of Life and Environmental Sci., Univ. of Tsukuba

Although the water pollution is not caused by human activities, dissolved ion content of most water samples in Higashi-Hachamantai area is larger than that in surrounding area. The sulfate ion  $(SO_4^{2-})$  concentration of water samples in the study area is especially larger than normal natural water samples. The purpose of this study is to investigate the origin and formation process of  $SO_4^{2-}$  in groundwater using sulfur isotopic ratio  $(d^{34}S)$ .

Major chemical compositions of water samples were divided into two types on the boundary of the Matsu River through the central part of study area. One is a Ca-HCO<sub>3</sub> (Iwate) type water in Kanazawa area at the southern part of the river and another is a Ca-SO<sub>4</sub> (Hachimantai) type water in Kashiwadai area at the northern part.

The  $d^{34}S$  of dissolved sulfate in Iwate type groundwater was different from that in Hachimantai type one as well as major chemical composition and d-excess. The  $d^{34}S$  values of two water samples in Iwate type were higher values of +10.0 and +12.3 per-mil, while those of two water samples in Hachimantai type were lower values of -2.6 and -1.6 per-mil. From the result of carbon isotopic ratio ( $d^{13}C$ ) in dissolved inorganic carbon, Iwate type groundwater is obviously affected by volcanic CO<sub>2</sub> gas. Therefore, SO<sub>4</sub><sup>2-</sup> in Iwate type groundwater seems to be originated from volcanic sulfur species, such as SO<sub>2</sub>. On the other hand, Hachimantai type groundwater with lower  $d^{34}S$  value seems to be produced by the oxidation of sulfide minerals such as Fe<sub>2</sub>S, since the Aka River which is an acid river containing acid mine drainage from Matsuo mine located on about 4km northwestern part of study area, has the lowest  $d^{34}S$  value between Iwate type groundwater (>10 per-mil) and the Aka River (-6.2 per-mil), is mixed with Iwate type groundwater which flows from the Mt. Iwate into Kashiwadai area, passing through under the Matsu River through the central part of study area. According to the measurement of flow rate in the Aka River, the infiltration water from the river would not contaminate the groundwater.

Keywords: Mt. Iwate, Hachimantai, groundwater, mixing, sulfate ion, sulfur isotopic ratio

(May 20-25 2012 at Makuhari, Chiba, Japan)

©2012. Japan Geoscience Union. All Rights Reserved.

AHW30-P14

Room:Convention Hall

Time:May 22 17:15-18:45

### Hydrogeology and groundwater flow system in the Mitaki river basin, Mie prefecture

MIYAOKA, Kunihide1\*

<sup>1</sup>Faculty of Education, Mie University

Groundwater is mainly used as a water resource in Yokkaichi city. Mitaki river basin is one of the most significant area to collect a good groundwater for water supply. But, recently, land use condition changes agricultural field to residential or commercial area. So, it is concerned the groundwater quality will change worse and the amount of groundwater reserves will decrease. It is necessary to make clear the actual condition of effect of land surface conditions to the shallow groundwater, to preserve a good aquifer for sustainable shallow groundwater resource supply.

The purposes of this study are to analyze the physical and chemical characteristics of shallow groundwater quality related to geomorphology, geology and land use. Water samples are collected at 85 measurement points of river and groundwater in the irrigation season (August, 2010) and the not irrigation season (December, 2010), and analyzed dissolved major ions and oxygen and hydro-stable isotope compositions.

There are some groundwater flow systems and these water qualities are different in each area. Water quality composition of groundwater flow system in the upstream area is similar to Mitaki river water. But, isotopic composition showed two types. There are different groundwater flow systems, one is local groundwater flow system which the recharge area is the foot of Suzuka mountains, another has relatively long residence time. In the downstream area, recharge area is on the hills which are distributed at northern and southern hills. In this area, Shallow groundwater is mixed with river water and hills water. These showed that Mitaki river water is recharge to the portion of sallow groundwater in the downstream area, but chemical characteristics is not affected to the shallow groundwater. So, chemical characteristics of shallow groundwater are closely related to geomorphogical, geological and land use conditions. Land use is crops, paddy field and residential area in the basin, so it is possible that this water quality type is effect by any human activities. Seasonal change of groundwater qualities is different in each area. It was summarized that shallow groundwater quality is affected by land surface conditions which is different in each area.

Keywords: Mitaki river, groundwater flow system, hydrogeology, recharge area, drinking water source well

(May 20-25 2012 at Makuhari, Chiba, Japan)

©2012. Japan Geoscience Union. All Rights Reserved.

AHW30-P15

Room:Convention Hall



Time:May 22 17:15-18:45

#### Chemical forms of arsenic in the arsenic polluted groundwater aquifer sediment in Sonargaon, Bangladesh

OKABAYASHI, Katsuki<sup>1</sup>, MASUDA, Harue<sup>1\*</sup>, Mitamura Muneki<sup>1</sup>, Maeda Shunsuke<sup>1</sup>

<sup>1</sup>Graduate School of Science Osaka City Univercity

Health desease caused by the arsenic contaminated groundwater reported in the 1990s, is still serious all over the world, mainly in Asian countries. It is important to reveal the formation mechanism of the arsenic contaminated groundwater to establish the mitigation plan. Chemical weathering of detrital minerals such as pyrite, biotite and chlorite are also suggested as the arsenic host materials in the aquifers.

The study area, Sonargaon, Bangladesh is located in the Ganges delta, which is known to the largest affected area in the world. The study area including in the old Brahmaputra basin is located at the boundary between the Pleistocene terrace and the Holocene flood plain. Arsenic contaminated groundwater occurs in the Holocene sandy aquifer. The underlying Pleistocene sandy aquifer, separated by the Pleistocene impermeable clay layer, is free from the arsenic. The studied samples are the 38m long drilled core sediments taken from the highest arsenic contaminated groundwater appearing area, where active recharge of ground water occurs.

The major mineralogy and the major and the trace elements were analyzed using powder X-ray diffractmetry (XRD) and X-ray fluorescence photometry (XRF).

After the sediments were decomposed by alkali fusion and dissolved into HCl solution, total arsenic concentration was determined using hydride generation atomic absorption spectrophotometry (HG-AAS). According to the BCR method, four different chemical forms of the arsenic was extracted; acid soluble form comprising carbonate mineral impurity and weakly adsorbed on the mineral surface, reducible form fixed in and strongly adsorbed on iron oxides/oxyhydroxides, oxydisable form mainly comprising organic matter and insoluble form comprising silicate and sulfide minerals. The extracted arsenic was determined with arsenic ?related metal ions using inductively coupled plasma mass spectrometer (ICP-MS).

The cored sediments consisted with medium to fine sand except uppermost 4m, which was land-fill. Major mineralogy was quatz and feldspar, and biotite, amphibole, chlorite, goethite and calcite were included as minor or trace minerals. Major chemistry, SiO2, Al2O3, Fe2O3, Na2O, K2O and CaO were 60-80wt%, 10wt%, 2-5wt%, 2-5wt%, 2-4wt% and 1-3wt% respectively. The mineralogy and chemistry are homogeneous throughout the sediment column, except the sediments from 10-15m depths, in which Fe2O3, MgO, Co and Ni were higher. Although the arsenic concentration was about 10mg/kg throughout the column, the slightly higher concentration was observed in the sediments at 6m, 14m, 24m and 35m depths.

Arsenic concentration of sequentially extracted solutions was 0.1-1.0mg/kg, 0.2-1.1mg/kg, 0.5-0.9mg/kg, a few-20mg/kg for each steps respectively. The chemical extraction analysis documented that the most of arsenic is fixed in the insoluble phases such as silicate and sulfide minerals. The arsenic concentration of reducible phases of the sediments at 3.8m and 35m depths are slightly higher, i.e., 4.3mg/kg and 6.9mg/kg respectively. The former is at the depth where groundwater level changes seasonally, and the latter is at where the underlying oxic Pleistcene sediment directly contacts to the Holocene contaminated aquifer sediment. The oxidisable phases are categorized as organic conpounds, however, small amount of chlorite contribute to the extracted elements of this study.

u-XRF and XAFS analyses performed at Spring-8 in 2010 from the other sediment column in the studied area revealed that the chlorite was a source mineral of arsenic. Biotite was not the source mineral of arsenic.

As a conclusion, Fe-oxyhydroxides/oxides are not the host of As. Thus, the chemical weathering of chlorite occurring at around the groundwater level would be the mechanism to release As into the Holocene groundwater aquifer of this area.

Keywords: arsenic, chlorite, speciation

(May 20-25 2012 at Makuhari, Chiba, Japan)

©2012. Japan Geoscience Union. All Rights Reserved.

AHW30-P16

Room:Convention Hall



Time:May 22 17:15-18:45

## Formation process of Arsenic contaminated groundwater at recharge area in Sonargaon, Bangladesh

MAEDA, Shunsuke<sup>1\*</sup>, MASUDA, Harue<sup>1</sup>, Muneki MItamura<sup>1</sup>, Katsuki Okabayashi<sup>1</sup>, Ashraf Ali Seddique<sup>2</sup>

<sup>1</sup>Faculty of science, Osaka city university, <sup>2</sup>Jessore Science and Technology University

Ganges delta plain is the largest affected area of As contaminated groundwater in the world. Since the As contaminated groundwater occurs mostly in the reducing aquifer condition in this area, the formation mechanism has been believed that the As adsorbed onto Fe-oxyhydroxides/oxides was released in association with reduction-dissolution of the host phase via microbial activity. However, in Sonargaon, located east from Dhaka in Bangladesh, the As contaminated groundwater occurs in the actively recharging and oxic zone, and the conventional mechanism cannot explain the case. In this area, a host phase of As is chlorite. Based on the chemistry of groundwaters taken from -5, -10 and -15 m test tube wells (total 12 wells) and about 50 household tube wells drilled in the actively recharging zone, we documented that the As was released between -5 and -10 m depth via chemical weathering of chlorite. In this area, the groundwater at -5 m contained ~0.4 mg/L As and 0.8 mg/L at -10 to -15 m, and >1.1 mg/L at -24 m (Maeda et al., 2011). In order to quantitatively argue the contribution of chemical weathering of detrital mineral(s) to the As and related chemical composition of As contaminated groundwater, REE elements of groundwaters and detrital plagioclase and chlorite picked from the contaminated aquifer sediments were analyzed using ICP-MS. Plagioclase is one of the most soluble mineral during chemical weathering and chlorite was the most plausible candidate of As source of the contaminated groundwater of this study. The obtained REE data was normalized using the data set of shale.

All REE paterns of the studied groundwater give the positive Eu anomaly, and most of those the negative Ce anomaly, which becomes larger with increasing depth. Groundwaters taken from test tube wells give the increasing As concentration with increasing concentrations of heavy REEs. REE concentrations of the chlorite are higher than those of the plagioclase, and the normalized concentrations are almost the same among the REEs. While, the plagioclase enriches in Eu, and the light REEs are enriched compared with the heavy REEs. As contaminated groundwaters of this area has Ca-(Mg)-HCO3 type major composition. Calcium and Mg are the major elements of plagioclase and chlorite. REE analysis confirmed that the chemical weathering of those minerals control even the major water chemistry.

Positive Eu and negative Ce anomalies do not have good correlation to the As concentration of the groundwaters. The positive Eu anomaly indicates active dissolution of plagioclase in the aquifer, while the dissolution of this mineral does not cause As contamination. Ce is easily oxidized in oxic aqueous condition from III to IV valance to be removed from the solution due to precipitation as oxide. Thus, the negative Ce anomaly indicates the reduction of groundwater with increasing depth of the aquifer. No relationship between As concentration and degree of negative Ce anomaly suggest that the As release into this groundwater aquifer does not occur in association with the reduction. In conclusion, the REE patterns of groundwaters and detrital minerals support our hypothesis that the As is released from congruent dissolution of detrital chlorite via chemical weathering.

Beneath the studied area, Holocene As contaminated aquifer and Pleistocene uncontaminated aquifer separated by the intercalated impermeable clay layer are present. However, the clay layer lacks just beneath the highest As contaminated well studied here, and the two aquifers directly contact to each other. Excess use of deeper groundwater for irrigation would promote accelerated vertical infiltration of oxic surface water into the shallow aquifer, and the appearance of oxic condition in the groundwater must cause As release from the chlorite via chemical weathering.

Keywords: arsenic contamination, groundwater, Bangladesh, Chlorite, weathering, rare earth element

(May 20-25 2012 at Makuhari, Chiba, Japan)

©2012. Japan Geoscience Union. All Rights Reserved.

AHW30-P17

Room:Convention Hall



Time:May 22 17:15-18:45

## Fate and source of nitrate contamination in the groundwater along its flow in Kumamoto region, using nitrate isotopes

TOKUNAGA, Takahiro<sup>1\*</sup>, SHIMADA, Jun<sup>1</sup>, HOSONO, Takahiro<sup>2</sup>, Haruhiko Nakata<sup>1</sup>, KAGABU, Makoto<sup>1</sup>, ONO, Masahiko<sup>1</sup>, Takanori Orishikida<sup>1</sup>

<sup>1</sup>Graduate School of Science and Technology, Kumamoto University, <sup>2</sup>Priority Organization for Innovation and Excellence, Kumamoto University

Kumamoto city has a population of about 0.7 million people. This region is unique in the world because 100% of the drinking water is dependent on groundwater. Huge amount of groundwater is stored in high permeable Quaternary volcanic deposits and andesitic lavas mainly composed of four volcanic layers associated with 4 times Aso volcanic eruptions.

Nitrate-nitrogen contamination of groundwater has previously been observed in the aquifer system in Kumamoto area. Nitrate-N concentration in groundwater has been increasing and exceeding 10 mg/l in some places. However, the source and fate of nitrogen in groundwater in this region has not yet been clarified. For sustainable utilization of groundwater in this region, this issue needs to be addressed. Therefore, the purpose of our study was to confirm the source of nitrogen in groundwater and to understand the fate of contaminant in groundwater system in this region using nitrogen isotope and oxygen isotope.

The main land-use is consisting of farm land and livestock farm in upland areas and rice paddies in the lowland area. It would therefore be possible that nitrate in groundwater is originated from fertilizers and livestock wastes. The other notable features of this area is that large amount of irrigation water using Shira River infiltrates into deep groundwater around mid-watershed area.

In the year 2011, water samples were collected from 68 production wells (shallow groundwater 15 samples, deep groundwater 53 samples) in January to March, from 50 private wells (shallow groundwater 31 samples, deep groundwater 19 samples) in July, and from 78 production wells (shallow groundwater 21 samples, deep groundwater 57 samples) in October to November, respectively.

Average nitrate concentration in shallow groundwater was 10.4 mg/l (Max 44.0mg/l) while that in deep groundwater was 11.8mg/l (Max 72.0mg/l). Nitrate concentrations in the groundwater were high in highland areas where groundwater recharges. Nitrogen isotope ratios of most of groundwater samples ranged from +2 to +7 permillage. With comparison of all possible source materials, the source of nitrate in groundwater in this area was estimated to be mineral fertilizers applied in the agricultural fields. This conclusion differs from earlier study that concludes the nitrate source as livestock waste.

On nitrogen isotope vs oxygen isotope diagram, the shallow and deep groundwater samples having nitrogen isotope of above 7 permillage plot along the evolutional line for denitrification. In spatial point of view, most of the denitrification phenomenon was found in coastal area. Denitrification rates of these groundwater samples are calculated above 90% in most of case. Nitrate concentration tends to be lower towards the end of flow path because significant denitrification is occurred at coastal area.

In addition, in mid-watershed area, reduction of nitrate concentration was also found due to the dilution effect with mixing of Shira River with much lower nitrate concentrations. Using hydrogen and oxygen isotope ratios and sulfate concentration, mixing rates of both end-members (Shira River water and groundwater in recharge area) were calculated. Mixing rates of Shira River into deep groundwater were estimated to be from 40% to 70%. All of these results are important information to be used in the program of groundwater resource management of the Kumamoto City.

Keywords: Groundwater contamination, NO3-N, Nitrate isotopes, Denitrification, Source of nitrate

(May 20-25 2012 at Makuhari, Chiba, Japan)

©2012. Japan Geoscience Union. All Rights Reserved.

AHW30-P18

Room:Convention Hall



Time:May 22 17:15-18:45

## Subsurface vertical temperature profile and estimated deep groundwater flow in the coastal zone at Horonobe area

KOSHIGAI, Masaru<sup>1\*</sup>, IKAWA, Reo<sup>1</sup>, MARUI, Atsunao<sup>1</sup>, HAGIWARA, Ikuo<sup>2</sup>, MACHIDA, Isao<sup>1</sup>

<sup>1</sup>Geological Survey of Japan, AIST, <sup>2</sup>Suncoh Consultants Co., Ltd.

Groundwater flow in coastal regions is greatly affected by changes in the shapes of saltwater/freshwater interfaces. Saltwater/freshwater interfaces can be broadly classified into two types (Marui and Yasuhara, 1999). The interface is frequently located in the offshore region owing to the influence of the hydraulic potential. Fresh groundwater discharges along this interface have been identified locally and globally as submarine groundwater discharges (eg., Church, 1996). In addition, fresh groundwater is expected to be present under the seabed; this store of fresh groundwater is attributed to the evolution of the groundwater flow system with long-term sea-level changes (e.g., Groen et al., 2000). Formation process in these cases is considered to be as follows. During the glacial state, e.g., Last Glacial Maximum, the seabed surface was exposed, and fresh groundwater flow systems were widely developed. Subsequently, with the rapid rise in sea level, low-permeability mud was deposited, and resulted in the suppression of seawater intrusion; thus, fresh groundwater was retained under the seabed.

In the study area located in the coastal zone at Horonobe, northern Hokkaido, deep drilling and geophysical exploration surveys have been carried out. The results revealed the continuous distribution of fresh groundwater from land to the offshore region (Marui et al., 2011). Distribution of this fresh groundwater extends up to 5 km offshore to a maximum depth of 200?300m. However, site data on groundwater flow were unavailable, and the formation processes of the groundwater environment were unclear. Hence, we investigated the subsurface temperature at the borehole DD-1 (depth: 1,004 m). Further, the deep groundwater flow scenario was evaluated on the basis of the subsurface vertical temperature profile.

Deep groundwater flow was divided into an upper active and a lower slow sections by a boundary at a depth of 275 m. The groundwater flow rate in the lower section was very low, to the extent that it could not be determined on the subsurface temperature. Pore-water chemistry varies greatly at the boundary at a depth of 500 m; fresh groundwater with different residence times are estimated to exist above the depth of 500 m (Machida et al., 2011). It is possible that the fresh groundwater below the depth of 275 m had accumulated in the past and stagnated because the groundwater flow estimated on the subsurface temperature reflects the present groundwater flow situation. Therefore, it is suggested that the groundwater environment at the study site strongly reflects not only the present groundwater flow situation but also the hydrogeological history concurrent with the long-term sea level changes. In addition, since sea-level change is a global geographical phenomenon, regions with similar hydrogeological features commonly have possibilities of similar groundwater environments.

Reference

Church, T. M. (1996) An underground route for the water cycle. Nature, 380, 579-614.

Groen, J., Velstra, J. and Meesters, A. G. C. A.(2000)Salinization processes in paleowaters in coastal sediments of Suriname: evidence from d37Cl analysis and diffusion modeling. Journal of Hydrology, 234, 1-20.

Machida, I., Ikawa, R., Koshigai, M., Nishizaki, S., Ito, N. and Marui, A.(2011) Vertical Profile of Pore Water Chemistry to 1000m Depth at a Coastal Area. Abstracts with Programs, GSA Annual Meeting & Exposition, 43, 287.

Marui, A., Uchida, T., Kusunose, K., Kouda, R. Machida, I., Ueda, T., Ikawa, R., Yokota, T., Koshigai, M., Ando, M., Ito, N., Yoshizawa, T. and Kohara, N. (2011) Annual report of research project on evaluation technological development of seawater/freshwater interface and concealed fault in the coastal zones. Geological Survey of Japan, AIST, 433p.

Marui, A. and Yasuhara, M. (1999) Studies on groundwater flow system with saltwater/freshwater interface. Journal of Japanese Association of Hydrogeological Science, 29, 1-12.

Keywords: Deep groundwater, Coastal area, Groundwater flow, Subsurface temperature, Sedimentary rocks, Horonobe area

(May 20-25 2012 at Makuhari, Chiba, Japan)

©2012. Japan Geoscience Union. All Rights Reserved.

AHW30-P19

Room:Convention Hall



Time:May 22 17:15-18:45

### Water quality synthesis analysis at period of winter in Niigata Prefecture Uono river basin

MORIMOTO, Yoichi<sup>1\*</sup>, KODERA, Koji<sup>2</sup>

<sup>1</sup>Hosei univ., <sup>2</sup>Hosei univ.

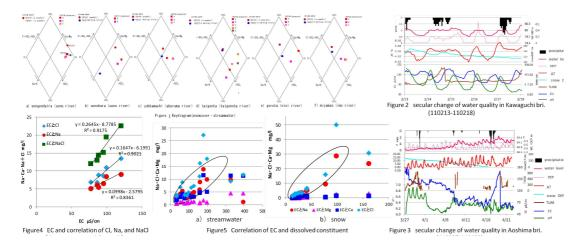
#### 1 Introduction

Uono river located in the Chuetsu area in Niigata Prefecture is a class A river where with MT, Tanigawa who is the prefectural boundary in Niigata Prefecture and Gunma Prefecture and it joins the Shinano river. The entire river basin is known as a heavy snowfall area. Therefore, it is a factor to cause the snow melting flood putting it in early summer at the early spring, and to change the river quality. Authors investigate the water quality in the Uono river basin in 2009, clarify the water quality variation that passes summer, winter, and year, gather the sample of the water quality observation, the depth of snow cover, and the snow in the entire river basin in addition in winter of 2009-2010,2010-2011 years, and have been considering the relation between the snow and the snowfall and the river quality in winter. It aimed to consider the water quality variation, the depth of snow cover change, and the snow conditions change in the same valley overall in this text based on the observational result every every day that had been done up to now in going winter of the result and one observation a week 2011-12 years and time, and to clarify the water quality variation at the period and the mechanism of the formation in winter.

2 Result and consideration

The day change is large, and in EC change of the snowfall period of the main stream downstream part, the maximum value is 153microS/cm, and is minimum and 94microS/cm. The decrease of EC value is not seen for the 14th though EC ground has decreased when the water level rises, and EC change does periodic movement every day.(Figure1)EC value decreased gradually, and it decreased rapidly until 2nd - 6th in April for the pH at the snow melting period. Moreover, an abrupt increase was seen from the night to early morning of the 19th - EC value the 20th. (figure2)When the relation between EC value and the dissolved constituent in the snowfall was seen, the correlation of Na and Cl was comparatively good, and the result of looking like was obtained in the stream water at the snow melting. Because these densities are higher than the density of Mg and Ca, the factor of a rapid rise of river EC value seems Na and Cl element that originates in the snow. (Figure 4 and Figure 5)

Keywords: Uono river basin, water quality synthesis analysis, water quality variation, diurnal variation, secular variation



(May 20-25 2012 at Makuhari, Chiba, Japan)

©2012. Japan Geoscience Union. All Rights Reserved.

AHW30-P20

Room:Convention Hall



Time:May 22 17:15-18:45

# Evaluation of effect of human activities on groundwater recharge and nitrogen load, using distributed hydrological model

SHIMIZU, Yuta1\*, ONODERA, Shin-ichi1

<sup>1</sup>Graduate School of Integrated Arts and Sciences, Hiroshima University

Recently, groundwater resource has been more important because of surface water resource is getting more unstable due to changing amount and intensity of precipitation by climate change. At the same time, groundwater has many problems by human activities such as contamination by nitrate from agricultural area and decreasing recharge area due to urbanization. For these problems, we could assess and evaluate the effect using distributed hydrological model. This study aims to evaluate the effect of human activities on groundwater recharge and nitrogen loading, using SWAT which is one of major distributed hydrological model. The study area is the Takaya watershed (141km<sup>2</sup>) which is one of tributaries in Ashida River system, western Japan. The model was run on two periods (1976 and 2006) for evaluation of the effect. The results indicate that no signal was detected in the upper portion (mountainous area) because there are not any land-use changes. In contrast, decline of groundwater recharge was confirmed in the lower portion because there are high activities with land-use change from paddy fields to residential area. Nitrogen loading from agricultural area into groundwater has decreased due to decline of the area, although the loading from residential area has increased due to population increasing.

Keywords: Human Activities, Groundwater Resharge, Nitrogen Load, Distributed Hydrological Model

(May 20-25 2012 at Makuhari, Chiba, Japan)

©2012. Japan Geoscience Union. All Rights Reserved.

AHW30-P21

Room:Convention Hall



Time:May 22 17:15-18:45

#### Separating Submarine Groundwater Discharge by using multi tracers in tidal zone.

YOSHIKAWA, Masashi<sup>1\*</sup>, ONODERA, Shin-ichi<sup>2</sup>, SAITO, Mitsuyo<sup>4</sup>, ONISHI, Koki<sup>1</sup>, SHIMIZU, Yuta<sup>3</sup>

<sup>1</sup>The graduated school of integrated arts and science, Hiroshima University, <sup>2</sup>Faculty of integrated arts and science, Hiroshima University, <sup>3</sup>Hiroshima University, <sup>4</sup>Center for marine environmental studies, Ehime University

Nutrient through Submarine Groundwater Discharge (SGD) is regarded to play important role rivals river discharge in coastal area. And there are many reports of variety of SGD base on local conditions such as geological compositions and land use(e.g. Slomp and Van Cappelen, 2004). And before now, some methods of estimation for SGD have been developed (e.g. Taniguchi and Fukuo, 1993; Burnett and Dulaiova, 2003). Recently, SGD could be separated as Fresh SGD and recirculated sea water (RSGD). In some case, nutrients production via recirculation is much higher than river discharge or FSGD (e.g. Santos et al., 2009). However, there are few sufficient researches to estimating nutrients supply via each SGD with separating them rigorously. Therefore, objective of this study is estimating nutrients supply via each SGD and flow rate of each SGD with separating them by using multi tracer.

This study is operated in the north side coast of Etajima city, Hiroshima. This area is a granite island located Seto inland sea which is a semi-enclosed sea. Annual rainfall is about 1100mm. Although river discharge is about 10% of rainfall, groundwater discharge is about 20-40% of rainfall (Onodera, 2008). And this area has a large tidal fluctuation. Observed maximum tidal fluctuation is about over 2m.

We use the method of estimation for SGD by using 222-Rn continuous measurement suggested by Burnett and Dulaiova (2003). And surface sea water samples were collected at same point of continuous radon measurement by 1 hour intervals. The flow rate of seawater was measured by laser Doppler anemometer (WH-ADCP: Teledyne RD instruments). Water samples were filtered with syringe filter. After sampling, water samples were preserved in cooler box. After observation, samples were taken back to laboratory, and frozen immediately. And we analyzed the nutrients by flow injection type spectral photometer (SwAAt, made by BLTEC), dissolved anion by ion chromatography. Analysis was operated with multi tracer. Before now, several this type of analysis are operated (e.g. Kim et al., 2005), but most of them analyzed only FSGD, and more widely scale. In this study, we estimated the nutrients flux via mixed SGD with FSGD and RSGD, and their flow rate by calculated mass balance of 222Rn, Cl-, SiO2-Si.

At result of the separation, FSGD was marked at -2.1\*105(m s-) to 1.5\*105(m s-). It was stable relatively. In contrast, RSGD had large fluctuation at -8.1\*105(m s-) to 12.3\*105(m s-). At a result of sum, most of positive values were occupied by RSGD. However, in some case, when RSGD flux was below zero, FSGD occupied 100% of all SGD. SGD was coordinated with tidal pumping in the basically trend. SGD recirculated in short time scale was intruded into the ground by tidal pumping up, and FSGD was increased. And in the ebb tide, much RSGD were confirmed. Over ten times larger RSGD flux was computed by comparison with FSGD flux. Next, the result of computing was compared with the flux calculated by the Radon mass balance method suggested in Burnett and Dulaiova(2003). Most of the flux in the radon mass balance was affected by FSGD flux. So, the possibility that we can get more sensitive result in the tidal zone in which RSGD is causable was replied.

Keywords: 222-Rn, tidal zone, recirculated seawater, submarine groundwater discharge

(May 20-25 2012 at Makuhari, Chiba, Japan)

©2012. Japan Geoscience Union. All Rights Reserved.

AHW30-P22

Room:Convention Hall



Time:May 22 17:15-18:45

#### Signals of sediment nutrients affected by submarine groundwater discharge in Seto Inland Sea Japan

JIN, Guangzhe<sup>1\*</sup>, ONODERA, Shin-ichi<sup>1</sup>, SAITO, Mitsuyo<sup>2</sup>, SHIMIZU, Yuta<sup>1</sup>, Xinyu Guo<sup>2</sup>, AMANO, Atsuko<sup>3</sup>, SATO, Takaharu<sup>1</sup>

<sup>1</sup>Hiroshima University, faculty of Integrated arts and science, <sup>2</sup>Center for marine environmental studies, Ehime University, <sup>3</sup>Geological Survey of Japan, AIST

Submarine groundwater discharge (SGD) is an important source of new nutrients, trace elements, and contaminants transfer to the coastal ocean in many parts of the world. Several studies showing that SGD makes a significant contribution to the nutrient budget of coastal waters. As the importance of SGD, it has led to growing research interest in this phenomenon. The nutrient interaction process and the signals of sediment in this discharge process as well as the long term effect of nutrient discharge through SGD are unknown.

The Seto Inland Sea is the largest semi-enclosed coastal sea area in Japan. The eutrophication incidents occurred in this area with most serious scale from the 1960s to 1970s. The contribution of nutrient discharge through SGD in some part of Seto Inland Sea area is focused by other researchers. In order to determine the sediment nutrient characteristics in this area, we compared the vertical variance of Nutrient in the sediment and sediment pore water between a costal bay area (Kojima Bay) which the nutrient discharge pattern is dominant by surface water is charge and a semi-enclosed bay (Hiuchi-Nada) which the nutrient discharge pattern is dominant by submarine ground water discharge in Seto-Inland Sea, Japan.

Sediment Core samples were taken by piston sampler and by diving in the field trip in 2009 and 2010. The sediment samples were analysed for the pore water nutrient and sediment phosphorus nitrogen, carbon content. The dating data of the sediment core was also determined by <sup>137</sup>Cs and <sup>210</sup>Pb analysis. The sediment pore water was extracted by centrifugation for 30 min at 3500 rpm .The sediment phosphorus content in the sediment was determined using the methods of Aspila. Sediment carbon and sediment nitrogen content were analysed by CHN analyzer. The nutrient content in pore water samples were measured by spectrophotometry.

Kojima Lake (an artificial lake by enclosed inner part of the Kojima bay) has captured higher phosphorus in sediment (0.37-1.19 mg/kg) than nearby Bay area (0.42-0.62 mg/kg) and Hiuchi-Nada area (0.45-0.63 mg/kg)in Seto Inland Sea. On the other hand it did not show the significant variations with depth in the sediments in Kojima bay and Hiuchi-Nada area. Different from the affection by river discharge, SGD did not result in big variations in sediment N and P properties, Nutrient discharge through SGD may more obviously affect the pore water nutrient content which is considered an important pathway of SGD nutrient discharge. The results shows that both the PO<sub>4</sub>-P and total phosphorus concentrations in sediment pore water are comparable higher in Hiuchi-Nada sediment samples than the pore water samples in Kojima Bay area. As the SGD is an important way of discharge the nutrient into the coastal area. Also in Seto-Inland sea area, Onodera et al. (2007) reported that the coastal groundwater around the Seto Inland Sea is characterized by high phosphorus concentration. The pore water TN shows that the Hiuchi-Nada area has lower TN concentrations compare to the Kojima bay core samples. The relationship between N and Pin the pore water shows significant difference trend between the two locations. Kojima bay area has high N:P ratios (average 322:1) and the values has been in increasing trend down core while Hiuchi-Nada area has a decreasing trend down core with relatively lower value (average 26:1). This may indicate nutrient of the pore water affected by different terrestrial resources between two locations rather than the different sediment accumulation process. The semi-enclosed bay sediment nutrient structure may have connection with submarine ground water discharge process reported by Saito et al. (2011) that provides a nutrient supply and water discharge affection.

Keywords: Sediment, Pore water, Submarine Groundwater Discharge, Phosphorus, Seto Inland Sea